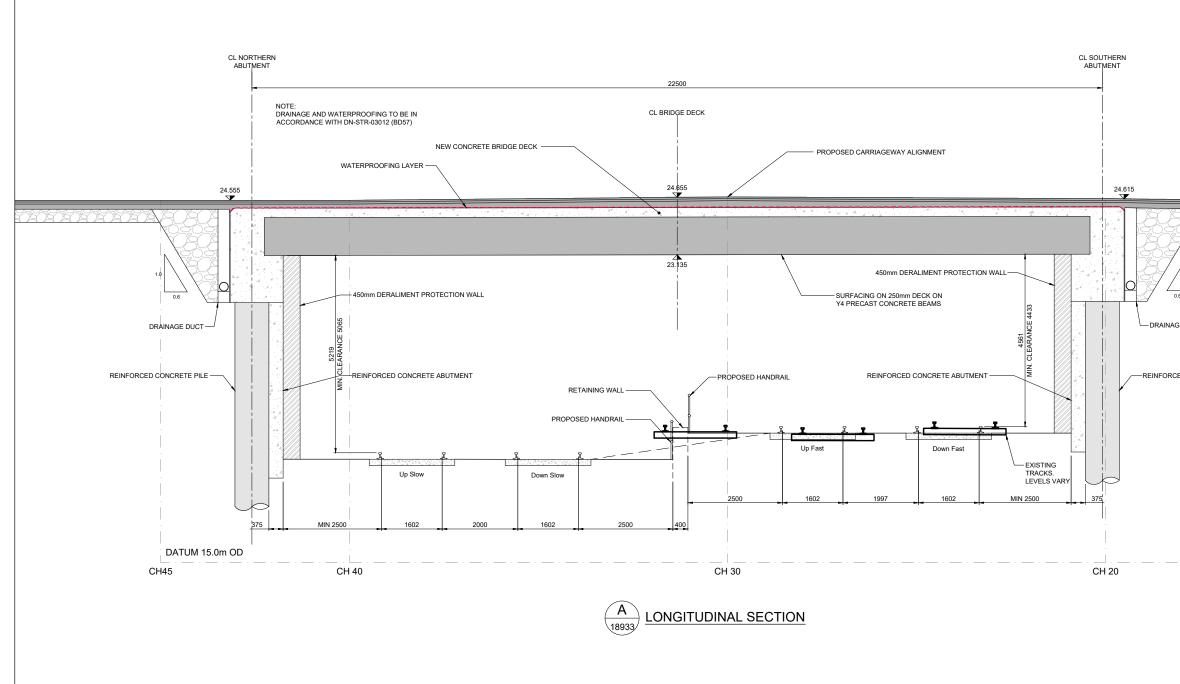


© Irish Rail (2022). This drawing is confidential and the copyright in it is owned by Irish Rail. This drawing must not be either loaned, copied or otherwise reproduced in whole or in part or used for any purpose without the prior permission of Irish Rail. © Ordnance Survey Ireland and government of Ireland. All O.S. Data used for plans are printed under: "Copyright Ordnance Survey Ireland" Survey No. 2039722. (OSI Aertal Data or OSI Lidar Data) & Survey No. 2022/OSI, NNA_180 (OSI Vector Data). All elevations are in metres and relate to OSI Goid Model (OSGM02) Mailn Head as defined by existing Project Control. All Co-ordinates are in Irish Transverse Mercator Grid (ITM) as		Darrie           Double         Rev           Double         Double           South West         Double           NTA         Double           South Head         Double           Double         Double	Date     Drn     Chk'd     App'd       Image: Chk'd     App'd     Image: Chk'd     Image: Chk'd       Image: Chk'd     Image: Chk'd     Image: Chk'd     Image: Chk'd       Image: Chk'd     Image: Chk'd	 Client     Engineering Designer     Project Title       Iarnród Éireann     TYPSA     ATKINS     Project Title       Date     15.10.21     1:50 @ A1     1:70 @ A3     Checked     Approved       15.10.21     Isuer     QMS Code     Drawing File Name	DART + SOUTH WEST MEMORIAL ROAD BRIDGE (OBC3) BRIDGE DECK CROSS SECTION
defined by OSi active GPS station Tallaght College (TLLG).	1/400000 @ A3		10.11.22 AOS GOH RM PLANNING ISSUE	5199586     TTA     DO NOT SCALE USE FIGURED DIMENSIONS ONLY	DP-04-23-DWG-RO-TTA-18935

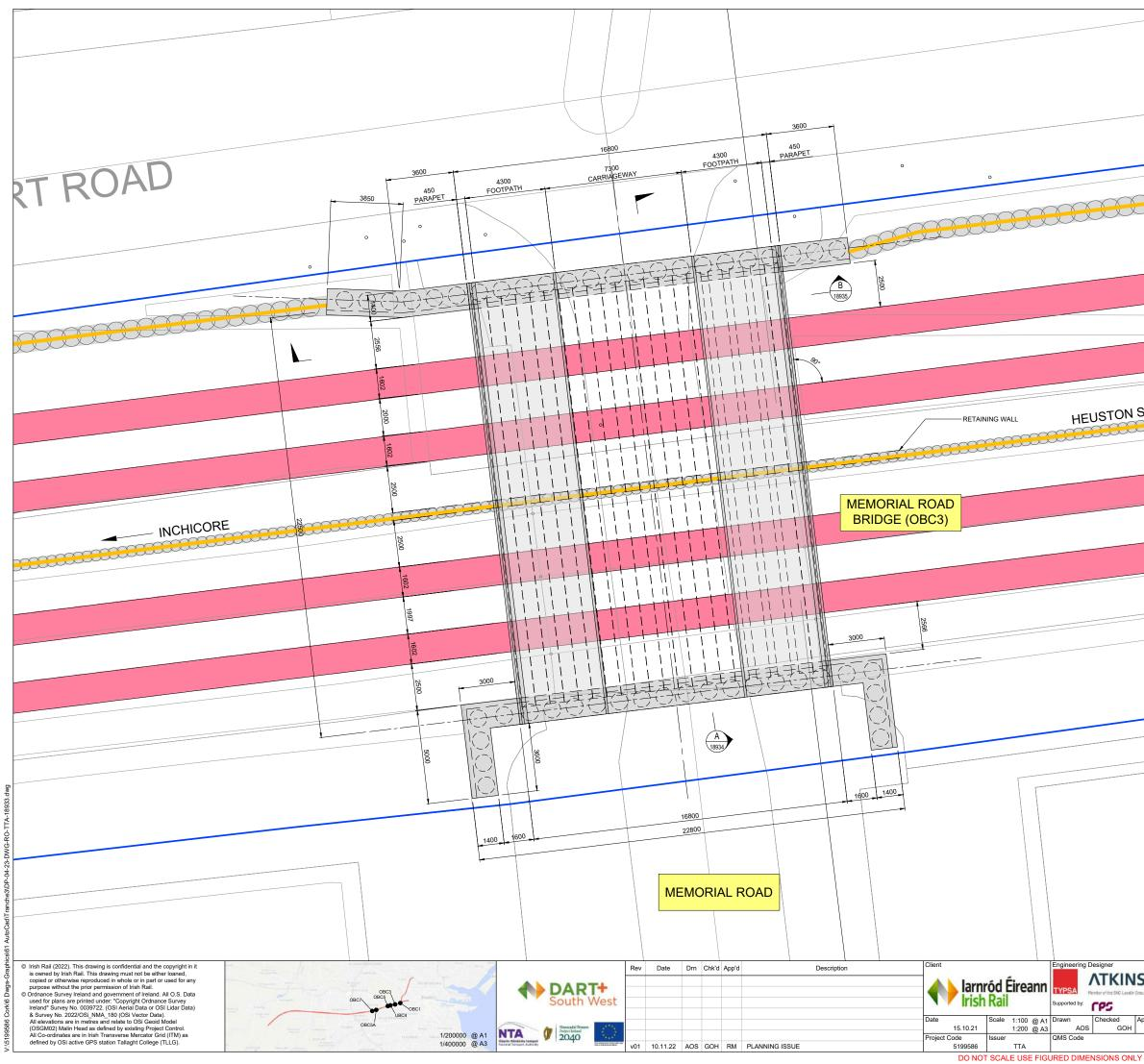
## DRAWING NOTES:

- All dimensions are in millimetres unless noted otherwise
   All levels are in metres relative to National Ordnance Datum unless noted otherwise
   Chainages are expressed in metres
   All angles are in degrees (0°-360°) unless noted otherwise
   Dimensions are not to be scaled from the drawings

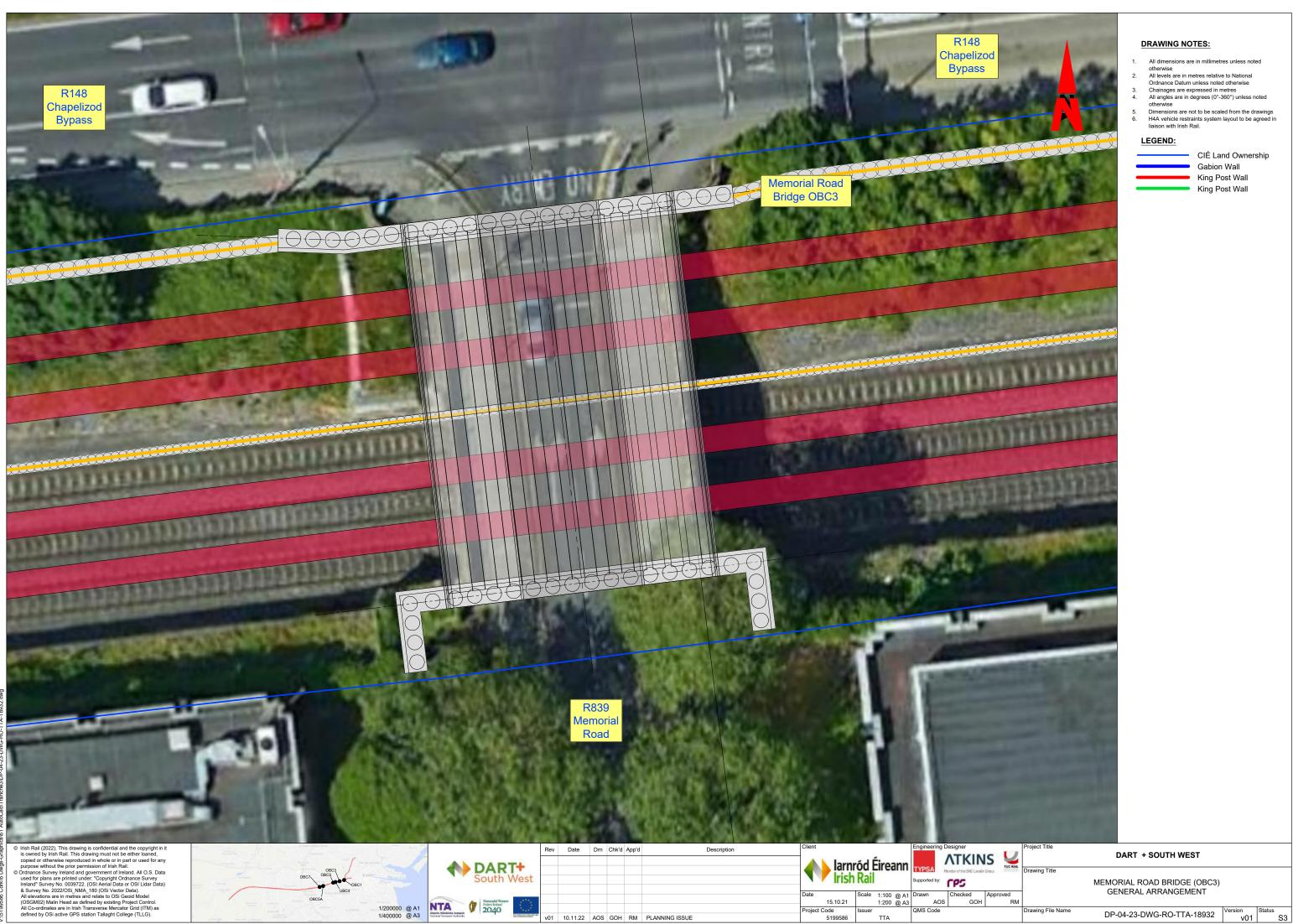




	DRAWING NOTES:         1. All dimensions are in millimetres unless noted otherwise         2. All levels are in metres relative to National Ordnance Datum unless noted otherwise         3. Chainages are expressed in metres         4. All angles are in degrees (0°-360°) unless noted otherwise         5. Dimensions are not to be scaled from the drawings							
1.0 .6 SE DUCT								
ED CONCRETE	PILE							
IS 💆	Project Title DART + SOUTH WEST							
Approved	Drawing Title MEMORIAL ROAD BRIDGE (OBC3) BRIDGE DECK LONGITUDINAL SECTION							
	Drawing File Name DP-04-23-DWG-RO-TTA-18934 Version Status V01 S3							



		DRAWING NOTES           1.         All dimensions are in millimetr otherwise           2.         All levels are in metres relative Ordnance Datum unless noted           3.         Chainages are expressed in n           4.         All angles are in degrees (0°-C otherwise           5.         Dimensions are not to be scale           LEGEND:           CIÉ Lar	res unless note e to National d otherwise netres 360°) unless no	oted awings
STATIO	DN			
	Project Title			
	Drawing Title	DART + SOUTH WEST RIAL ROAD BRIDGE (OBC3) BRIDGE DECK PLAN		
Approved RM	Drawing File Name DP-	04-23-DWG-RO-TTA-18933	Version v01	Status S3



DO NOT SCALE USE FIGURED DIMENSIONS ONLY

