

1/200000 @ A1 1/400000 @ A3

NTA

mpair 0 Tionscadal Birean Project Ireland 2040

v01 10.11.22 DB JX JAP PLANNING ISSUE

28.04.22 As SHOWN @ A1 Drawn 28.04.22 As SHOWN @ A3 DB Project Code 5199586 Issuer TTA QMS Code DO NOT SCALE USE FIGURED DIMENSIONS OF

# LEGEND:

# EXISTING CIÉ PROPERTY OWNERSHIP BOUNDARY

- H4A CONTAINMENT
- CARRIAGEWAY
- PROPOSED FOOTPATH
- PROPOSED SHARED SPACE
- PROPOSED RAISED CYCLE TRACK / LANE
- PROPOSED ON ROAD CYCLE LANE
- PROPOSED TACTILE PAVING (CONTROLLED) PROPOSED TACTILE PAVING (UNCONTROLLED)
- PROPOSED GRASS VERGE

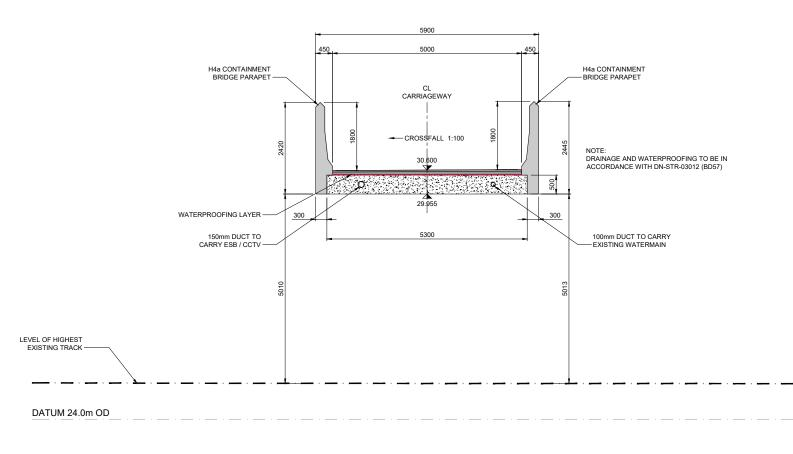
EXISTING GRASS VERGE TO BE RETAINED

### NOTES :

- ALL DIMENSIONS ARE IN MILLIMETERS UNLESS NOTED OTHERWISE.
- OTHERWISE. 2. ALL LEVELS ARE IN METRES RELATIVE TO NATIONAL ORDNANCE DATUM UNLESS NOTED OTHERWISE. 3. CHAINAGES ARE EXPRESSED IN METERS. 4. ALL ANGLES ARE IN DEGREES (0°80°) UNLESS NOTED OTHERWISE. 5. DIMENSION OF NOT TO BE OCUMENTS
- 5. DIMENSIONS ARE NOT TO BE SCALED FROM THE DRAWING

		Project Title	DART + SOUTH WEST					
		Drawing Title CEMETERY ROAD OVERBRIDGE (OBO10) ROAD PLAN, PROFILE AND SECTION						
C	Approved JAP			,				
		Drawing File Name	DP-04-2	3-DWG-RO-TTA-1	8970	Version v01	Status Status	S3
N	Y							

J>



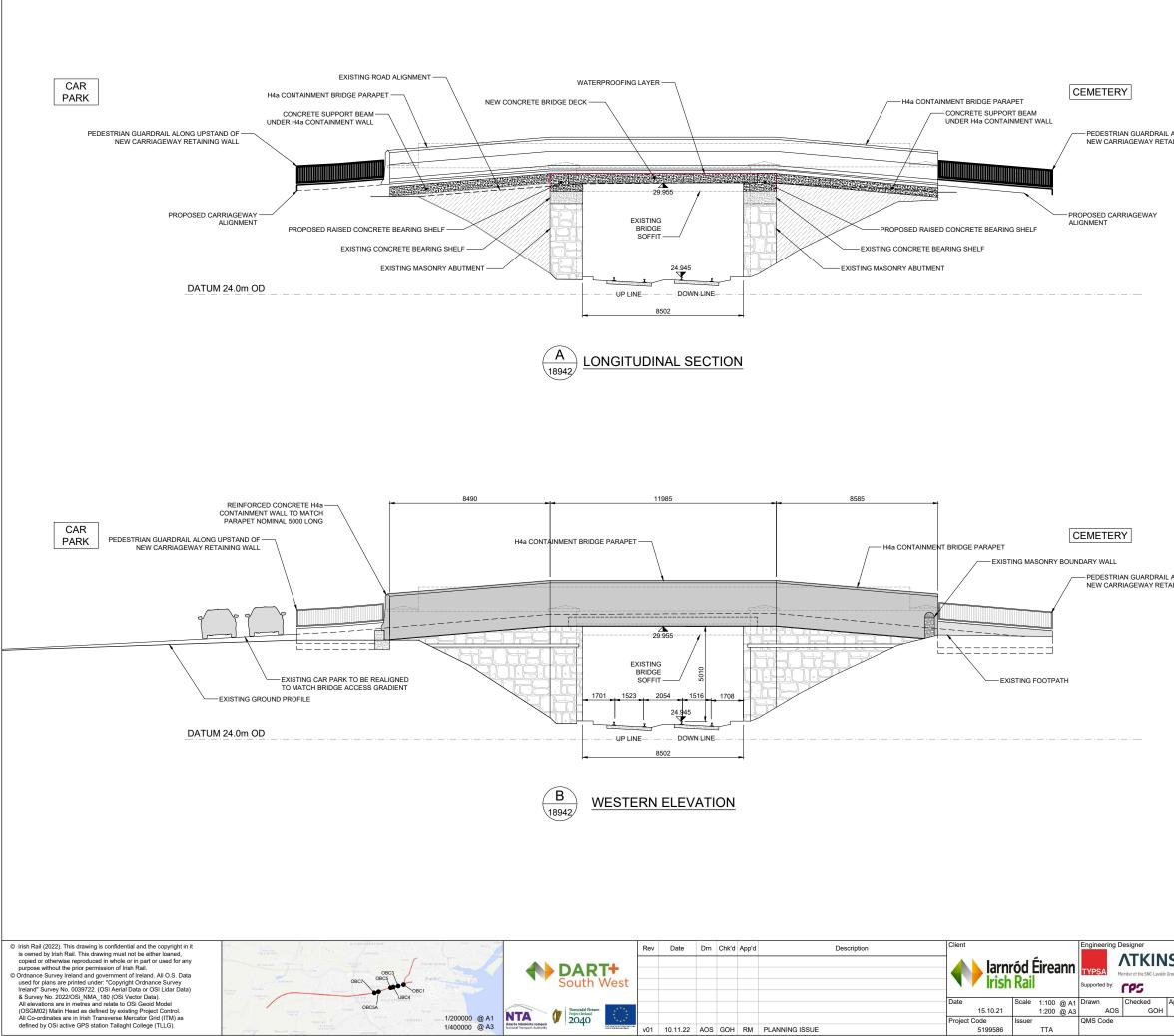




### DRAWING NOTES:

- All dimensions are in millimetres unless noted otherwise
   All levels are in metres relative to National Ordnance Datum unless noted otherwise
   Chainages are expressed in metres
   All angles are in degrees (0°-360°) unless noted otherwise
   Dimensions are not to be scaled from the drawings

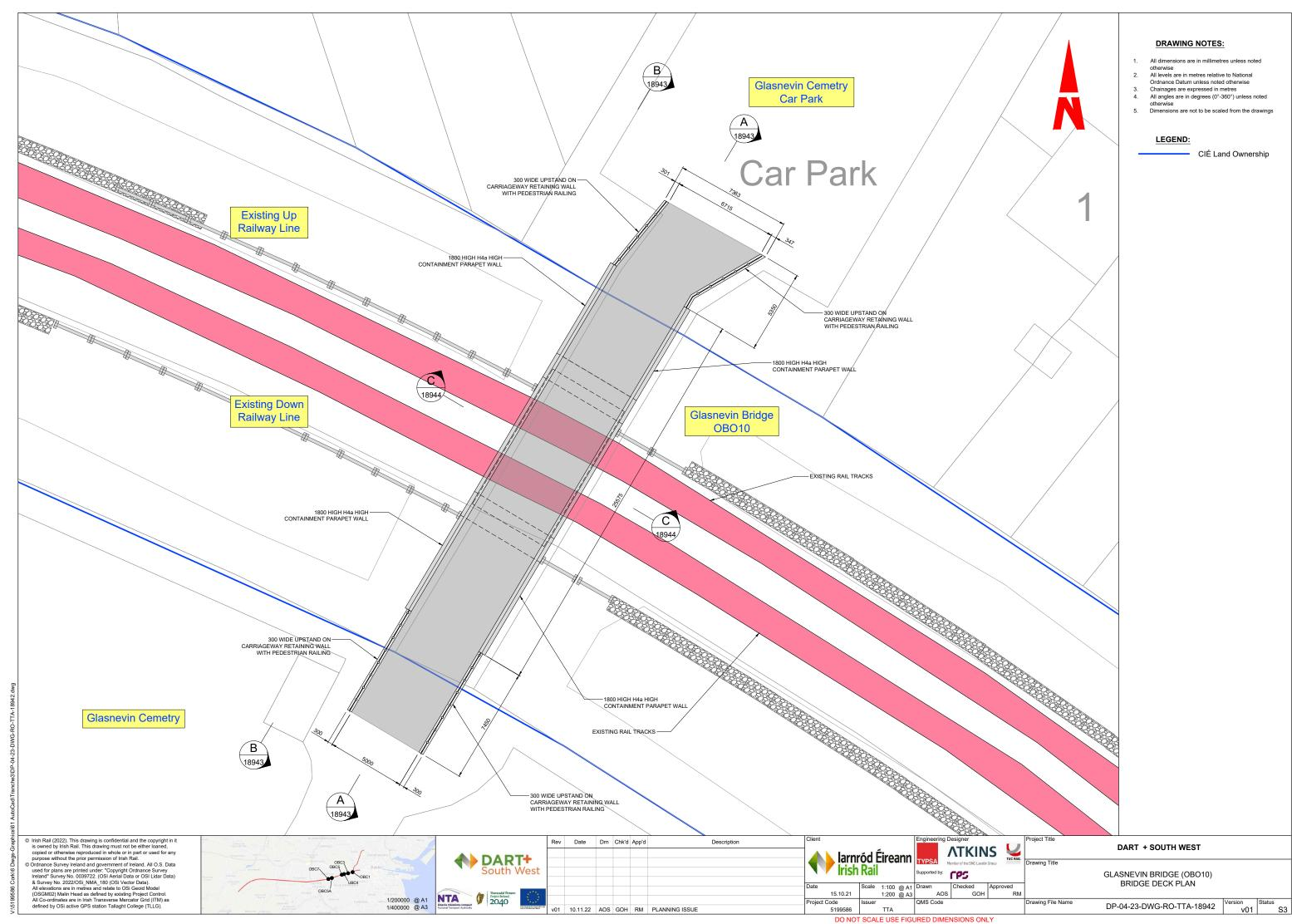
		Project Title						
Ν				DART + SOUTH WEST				
valin	Group	Drawing Title						
Approved		GLASNEVIN BRIDGE (OBO10) BRIDGE DECK CROSS SECTION						
		Drawing File Name	DP	-04-23-DWG-RO-TTA-18944	Version v01	Status	S3	
NL	Y							

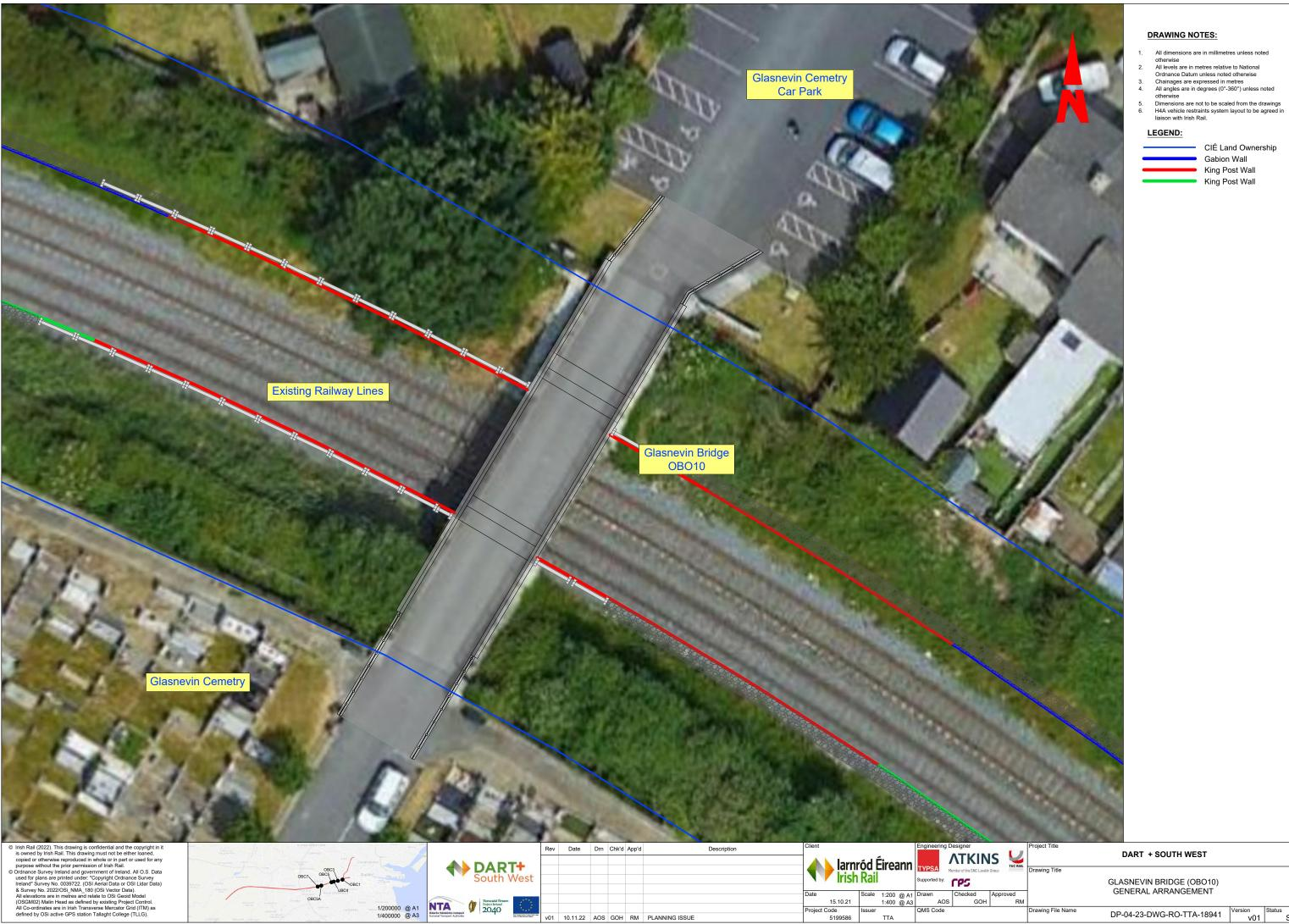


v01 10.11.22 AOS GOH RM PLANNING ISSUE

	DRAWING NOTES:						
	<ol> <li>All dimensions are in millimetres unless noted otherwise</li> </ol>						
	2. All levels are in metres relative to National Ordnance Datum unless noted otherwise						
	<ol> <li>Chainages are expressed in metres</li> <li>All angles are in degrees (0°-360°) unless noted otherwise</li> </ol>						
	5. Dimensions are not to be scaled from the drawings						
ALONG UPST AINING WALL	rand of						
ALONG UPS1							
AINING WALL							
	Project Title						
	DART + SOUTH WEST						
Group	Drawing Title GLASNEVIN BRIDGE (OBO10) BRIDGE DECK LONGITUDINAL SECTION AND ELEVATION						
Approved RM							
	Drawing File Name DP-04-23-DWG-RO-TTA-18943 Version V01 S3	;					

DO NOT SCALE USE FIGURED DIMENSIONS ONLY





## DRAWING NOTES:

CIÉ Land Ownership Gabion Wall King Post Wall King Post Wall