

- ### Legend
- Dublin City Industrial Heritage (DCIH)
 - DCC RPS
 - KCC RPS
 - SDCC RPS
 - NIAH
 - Demesnes and Gardens
 - Redline Development Boundary
 - Zone of Influence (50m Buffer)



© OpenStreetMap (and) contributors, CC-BY-SA

© Irish Rail (2022). This drawing is confidential and the copyright in it is owned by Irish Rail. This drawing must not be either loaned, copied or otherwise reproduced in whole or in part or used for any purpose without the prior permission of Irish Rail.

© Ordnance Survey Ireland and government of Ireland. All O.S Data used for plans are printed under: "Copyright Ordnance Survey Ireland" Survey No. 0039722. (OSI Aerial Data or OSI Lidar Data) & Survey No. 2022/OSI NMA_180 (OSI Vector Data). All elevations are in metres and relate to OSI Geoid Model (OSGM02) Mean Head as defined by existing Project Control. All Co-ordinates are in Irish Transverse Mercator Grid (ITM) as defined by OSI active GPS station Tallaght College (TLLG).



Rev	Date	Dm	Ch'd	App'd	Description	Client	Project Title
v03	01/02/2023	JS	CD	CR	Structures of Architectural Heritage		DART + SOUTH WEST
v02	11/11/2022	JS	CD	CR	Structures of Architectural Heritage		
v01	06/09/2022	JS	CD	CR	Description		

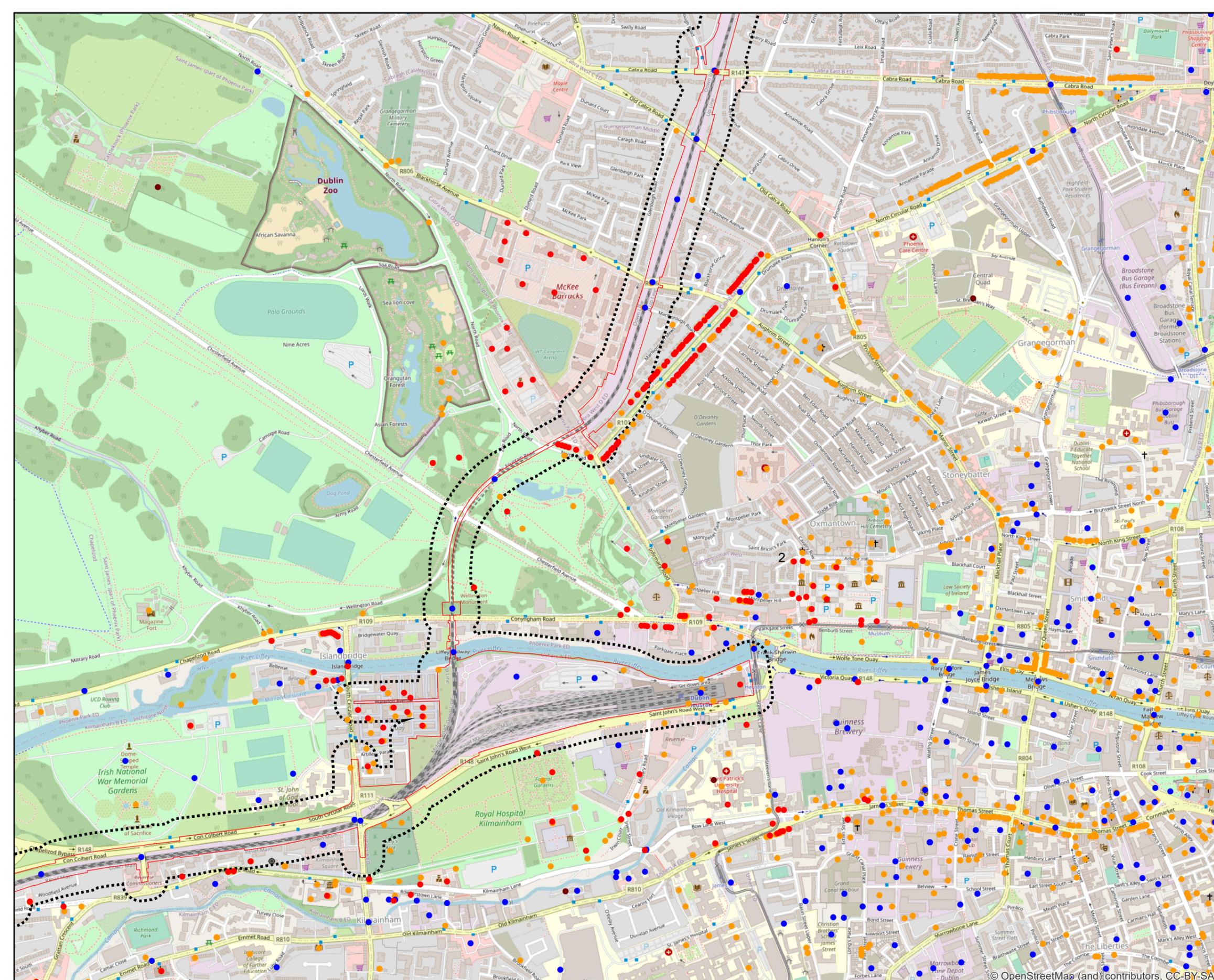
Date	01/02/2023	Scale	1:10,000 @ A3	Drawn	JS	Checked	HF
Project Code	5195886	Issuer	TTA	Approved	AG	Drawing File Name: DP-04-23-DWG-EV-TTA-23808	

Drawing Title: Figure 21.1 Structures of Architectural Heritage Significance (Sheet 1 of 10)		Version: v03	Status: S3
Drawing File Name: DP-04-23-DWG-EV-TTA-23808		Version: v03	Status: S3

DO NOT SCALE USE FIGURED DIMENSIONS ONLY

Legend

- Dublin City Industrial Heritage (DCIH)
- DCC RPS
- KCC RPS
- SDCC RPS
- NIAH
- Demesnes and Gardens
- Redline Development Boundary
- Zone of Influence (50m Buffer)



© OpenStreetMap (and) contributors, CC-BY-SA

© Irish Rail (2022). This drawing is confidential and the copyright in it is owned by Irish Rail. This drawing must not be either loaned, copied or otherwise reproduced in whole or in part or used for any purpose without the prior permission of Irish Rail.

© Ordnance Survey Ireland and government of Ireland. All O.S Data used for plans are printed under "Copyright Ordnance Survey Ireland" Survey No. 0039722. (OSI Aerial Data or OSI Lidar Data) & Survey No. 2022/OSI NMA_180 (OSI Vector Data). All elevations are in metres and relate to OSI Geoid Model (OSGM02) Mean Head as defined by existing Project Control. All Co-ordinates are in Irish Transverse Mercator Grid (ITM) as defined by OSI active GPS station Tallaght College (TLLG).



Rev	Date	Dm	Ch'k'd	App'd	Description
v03	01/02/2023	JS	CD	CR	Structures of Architectural Heritage
v02	11/11/2022	JS	CD	CR	Structures of Architectural Heritage
v01	06/09/2022	JS	CD	CR	Description

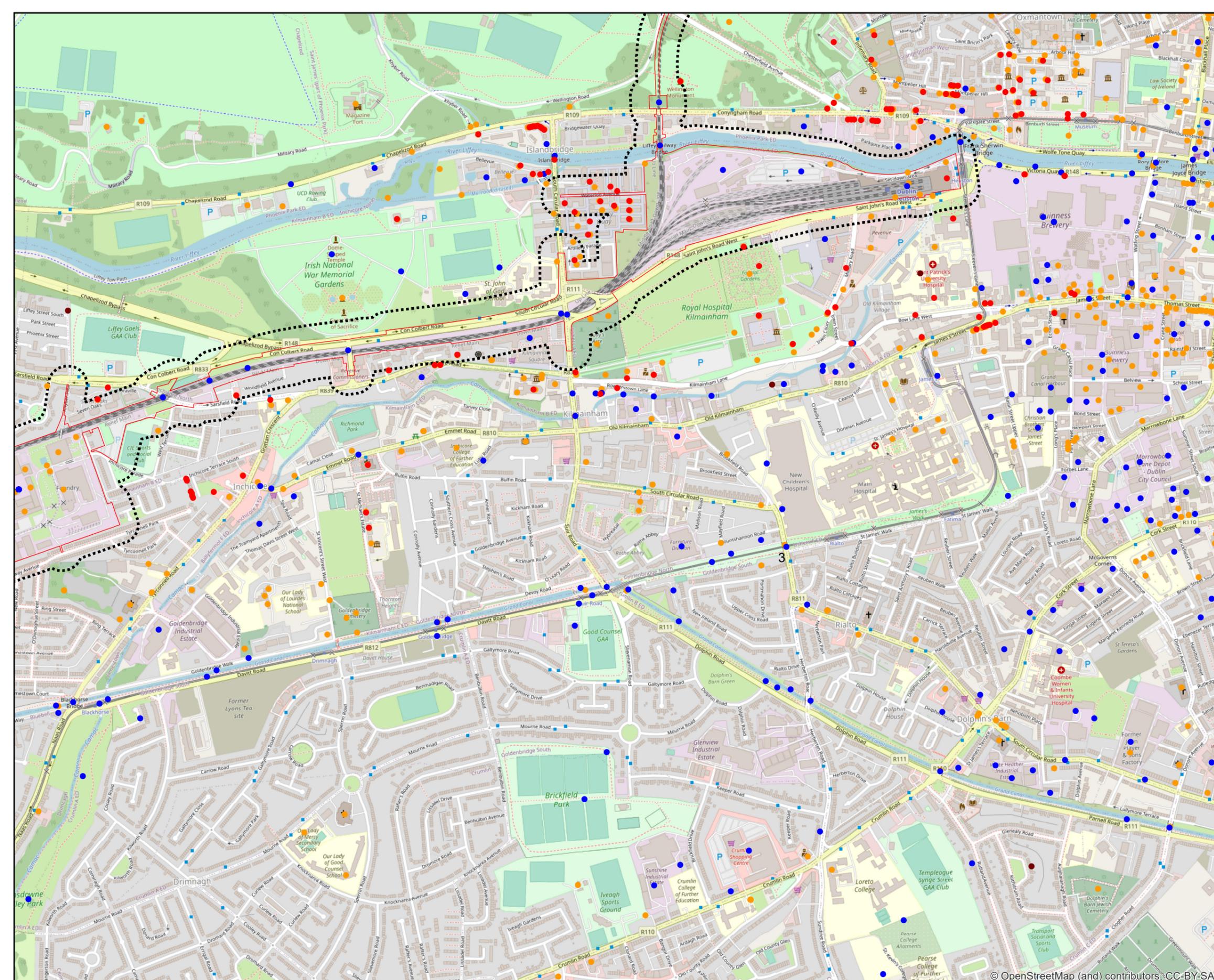
Date	01/02/2023	Scale	1:10,000 @ A3	Drawn	JS
Project Code	5195886	Issuer	TTA	Checked	HF
Client	Iarnród Éireann Irish Rail		Approved	AG	
Engineering Designer	ATKINS		QMS Code		

Project Title	DART + SOUTH WEST	
Drawing Title	Figure 21.1 Structures of Architectural Heritage Significance (Sheet 2 of 10)	
Drawing File Name	DP-04-23-DWG-EV-TTA-23808	Status
Version	v03	

DO NOT SCALE USE FIGURED DIMENSIONS ONLY

Legend

- Dublin City Industrial Heritage (DCIH)
- DCC RPS
- KCC RPS
- SDCC RPS
- NIAH
- Demesnes and Gardens
- Redline Development Boundary
- Zone of Influence (50m Buffer)



© OpenStreetMap (and) contributors, CC-BY-SA

© Irish Rail (2022). This drawing is confidential and the copyright in it is owned by Irish Rail. This drawing must not be either loaned, copied or otherwise reproduced in whole or in part or used for any purpose without the prior permission of Irish Rail.

© Ordnance Survey Ireland and government of Ireland. All O.S Data used for plans are printed under: "Copyright Ordnance Survey Ireland" Survey No. 0039722. (OSI Aerial Data or OSI Lidar Data) & Survey No. 2022/OSI_NMA_180 (OSI Vector Data). All elevations are in metres and relate to OSI Geoid Model (OSGM02) Mean Head as defined by existing Project Control. All Co-ordinates are in Irish Transverse Mercator Grid (ITM) as defined by OSI active GPS station Tallaght College (TLLG).



Rev	Date	Dm	Ch'd	App'd	Description
v03	01/02/2023	JS	CD	CR	Structures of Architectural Heritage
v02	11/11/2022	JS	CD	CR	Structures of Architectural Heritage
v01	06/09/2022	JS	CD	CR	Description

Client: **Iarnród Éireann Irish Rail**

Engineering Designer: **ATKINS** (Member of the SNC-Lavalin Group), supported by **RPS**

Date: 01/02/2023 | Scale: 1:10,000 @ A3

Project Code: 5195886 | Issuer: TTA

Drawn: JS | Checked: HF | Approved: AG

QMS Code: _____

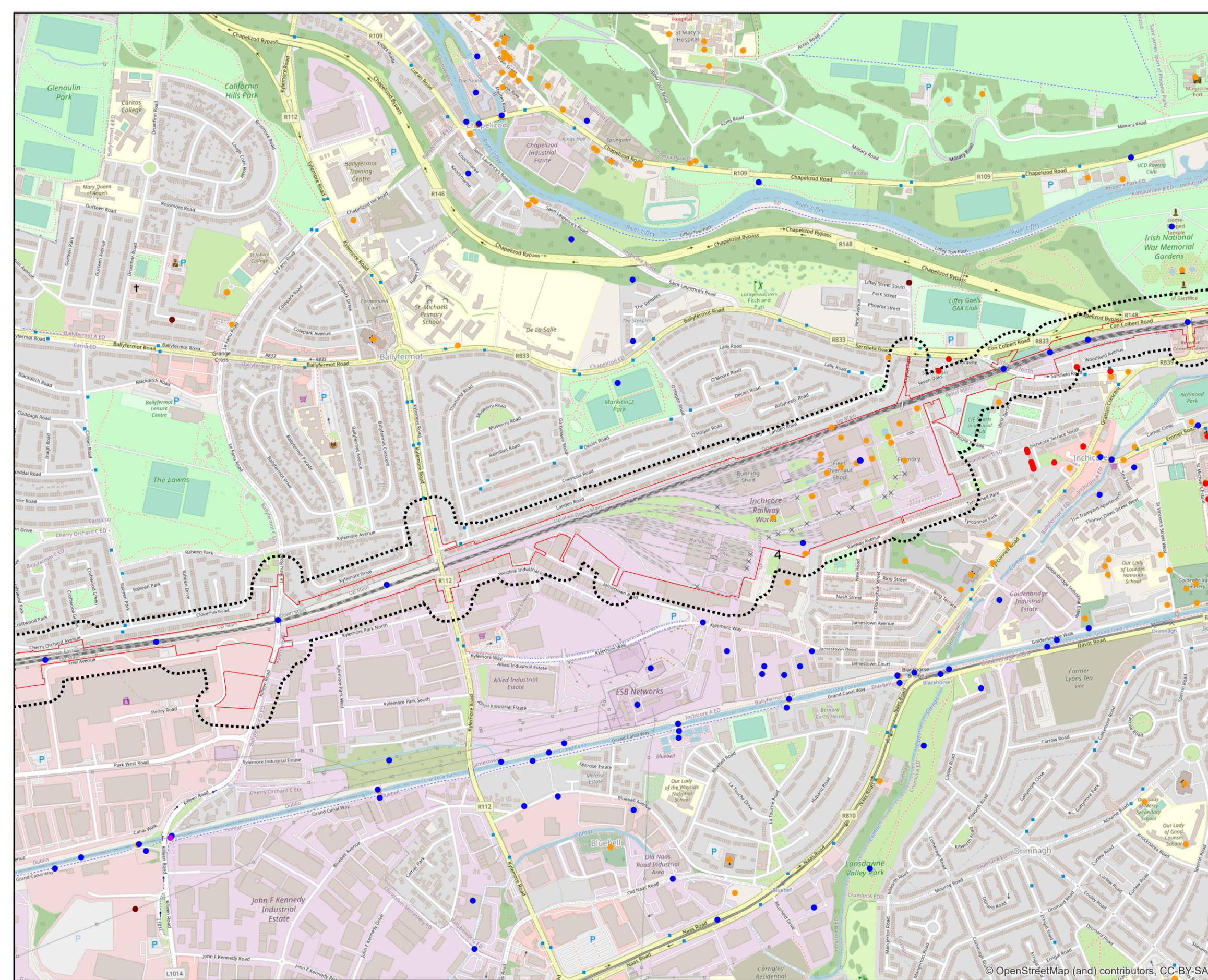
Project Title: **DART + SOUTH WEST**

Drawing Title: **Figure 21.1 Structures of Architectural Heritage Significance (Sheet 3 of 10)**

Drawing File Name: **DP-04-23-DWG-EV-TTA-23808**

Version: v03 | Status: S3

DO NOT SCALE USE FIGURED DIMENSIONS ONLY



- ### Legend
- Dublin City Industrial Heritage (DCIH)
 - DCC RPS
 - KCC RPS
 - SDCC RPS
 - NIAH
 - Demesnes and Gardens
 - Redline Development Boundary
 - Zone of Influence (50m Buffer)



© OpenStreetMap (and) contributors, CC-BY-SA

© Irish Rail (2022). This drawing is confidential and the copyright in it is owned by Irish Rail. This drawing must not be either loaned, copied or otherwise reproduced in whole or in part or used for any purpose without the prior permission of Irish Rail.

© Ordnance Survey Ireland and government of Ireland. All O.S Data used for plans are printed under: "Copyright Ordnance Survey Ireland" Survey No. 0039722. (OSI Aerial Data or OSI Lidar Data) & Survey No. 2022/OSI NMA_180 (OSI Vector Data). All elevations are in metres and relate to OSI Geoid Model (OSGM02) Mean Head as defined by existing Project Control. All Co-ordinates are in Irish Transverse Mercator Grid (ITM) as defined by OSI active GPS station Tallaght College (TLLG).



Rev	Date	Dm	Ch'd	App'd	Description
v03	01/02/2023	JS	CD	CR	Structures of Architectural Heritage
v02	11/11/2022	JS	CD	CR	Structures of Architectural Heritage
v01	06/09/2022	JS	CD	CR	Description

Client: **Iarnród Éireann Irish Rail**

Engineering Designer: **ATKINS** (Member of the SNC-Lavalin Group), supported by **RPS**

Date: 01/02/2023 | Scale: 1:10,000 @ A3

Project Code: 5195886 | Issuer: TTA

Drawn: JS | Checked: HF | Approved: AG

QMS Code: _____

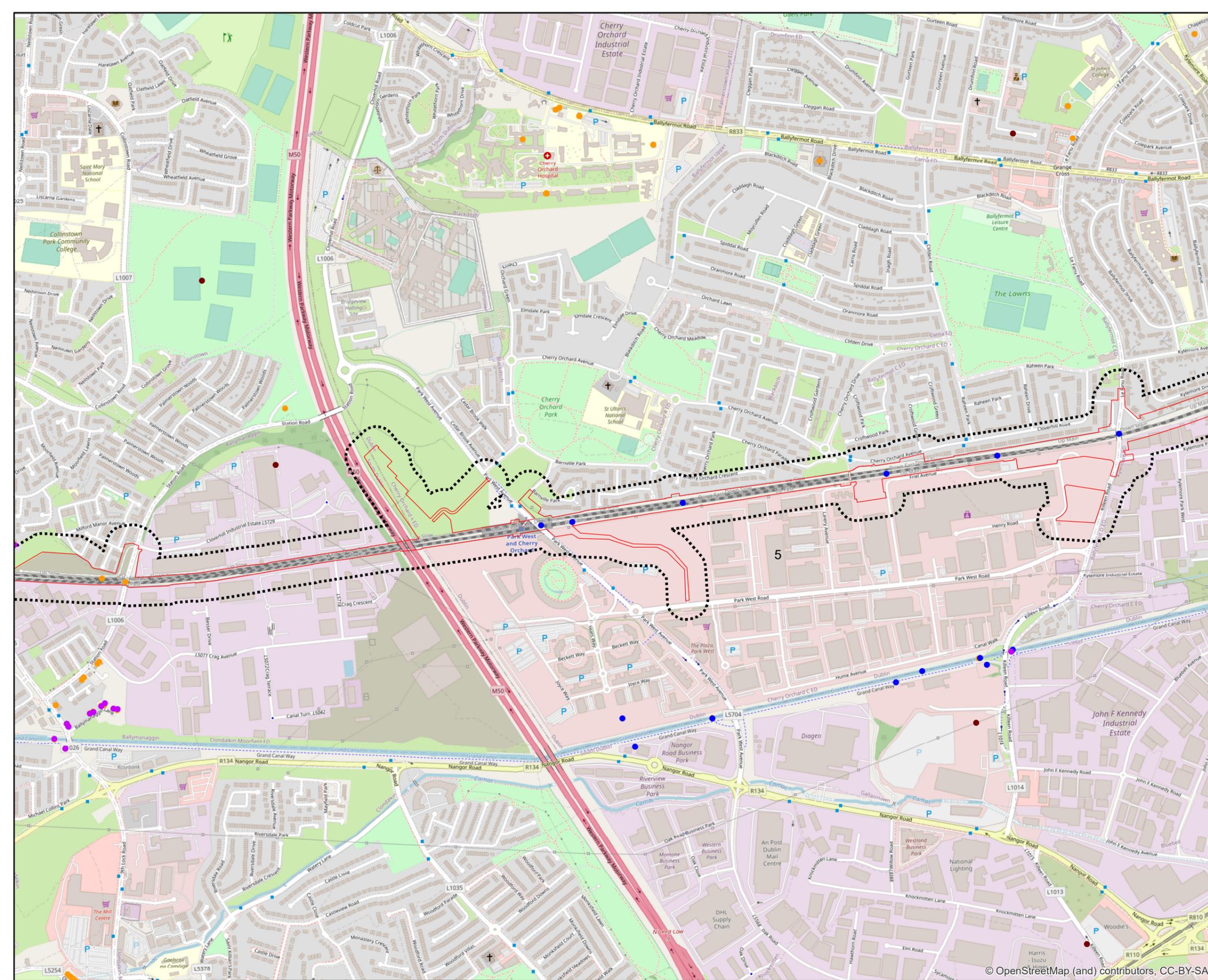
Project Title: **DART + SOUTH WEST**

Drawing Title: **Figure 21.1 Structures of Architectural Heritage Significance (Sheet 4 of 10)**

Drawing File Name: **DP-04-23-DWG-EV-TTA-23808**

Version: v03 | Status: S3

DO NOT SCALE USE FIGURED DIMENSIONS ONLY



- ### Legend
- Dublin City Industrial Heritage (DCIH)
 - DCC RPS
 - KCC RPS
 - SDCC RPS
 - NIAH
 - Demesnes and Gardens
 - Redline Development Boundary
 - Zone of Influence (50m Buffer)



© OpenStreetMap (and) contributors, CC-BY-SA

© Irish Rail (2022). This drawing is confidential and the copyright in it is owned by Irish Rail. This drawing must not be either loaned, copied or otherwise reproduced in whole or in part or used for any purpose without the prior permission of Irish Rail.

© Ordnance Survey Ireland and government of Ireland. All O.S Data used for plans are printed under: "Copyright Ordnance Survey Ireland" Survey No. 0039722. (OSI Aerial Data or OSI Lidar Data) & Survey No. 0022/OSI NMA_180 (OSI Vector Data). All elevations are in metres and relate to OSI Geoid Model (OSGM02) Mean Head as defined by existing Project Control. All Co-ordinates are in Irish Transverse Mercator Grid (ITM) as defined by OSI active GPS station Tallaght College (TLG).



Rev	Date	Dm	Ch'd	App'd	Description
v03	01/02/2023	JS	CD	CR	Structures of Architectural Heritage
v02	11/11/2022	JS	CD	CR	Structures of Architectural Heritage
v01	06/09/2022	JS	CD	CR	Description

Client: **Iarnród Éireann Irish Rail**

Engineering Designer: **ATKINS** (Member of the SNC Lavalin Group), supported by **RPS**

Date: 01/02/2023 | Scale: 1:10,000 @ A3

Project Code: 5195886 | Issuer: TTA

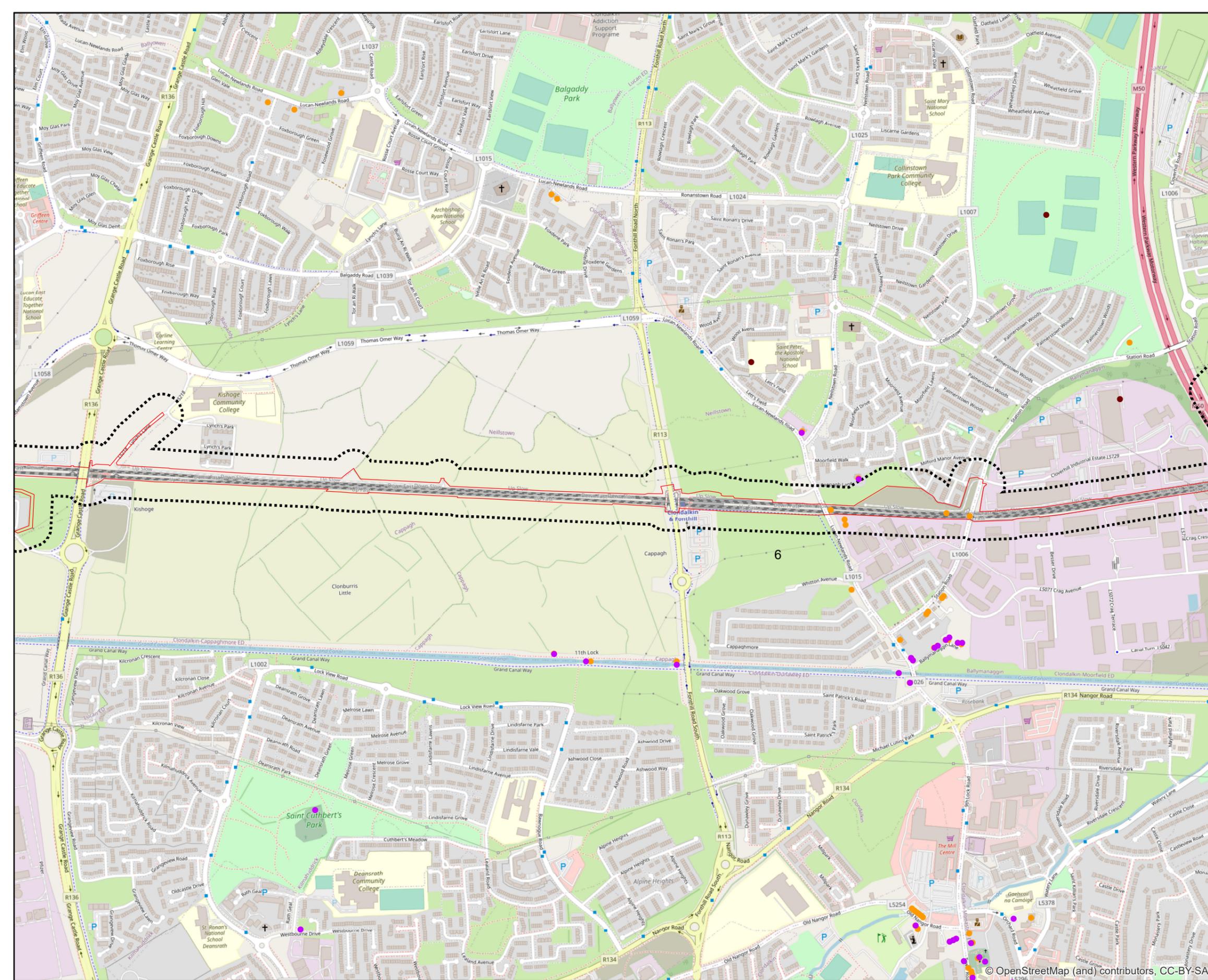
Drawn: JS | Checked: HF | Approved: AG

Project Title	DART + SOUTH WEST		
Drawing Title	Figure 21.1 Structures of Architectural Heritage Significance (Sheet 5 of 10)		
Drawing File Name	DP-04-23-DWG-EV-TTA-23808	Version	v03
Status	S3		

DO NOT SCALE USE FIGURED DIMENSIONS ONLY

Legend

- Dublin City Industrial Heritage (DCIH)
- DCC RPS
- KCC RPS
- SDCC RPS
- NIAH
- Demesnes and Gardens
- Redline Development Boundary
- Zone of Influence (50m Buffer)



© OpenStreetMap (and) contributors, CC-BY-SA

© Irish Rail (2022). This drawing is confidential and the copyright in it is owned by Irish Rail. This drawing must not be either loaned, copied or otherwise reproduced in whole or in part or used for any purpose without the prior permission of Irish Rail.

© Ordnance Survey Ireland and government of Ireland. All O.S Data used for plans are printed under: "Copyright Ordnance Survey Ireland" Survey No. 0039722. (OSI Aerial Data or OSI Lidar Data) & Survey No. 2022/OSI NMA_180 (OSI Vector Data). All elevations are in metres and relate to OSI Geoid Model (OSGM02) Mean Head as defined by existing Project Control. All Co-ordinates are in Irish Transverse Mercator Grid (ITM) as defined by OSI active GPS station Tallaght College (TLLG).

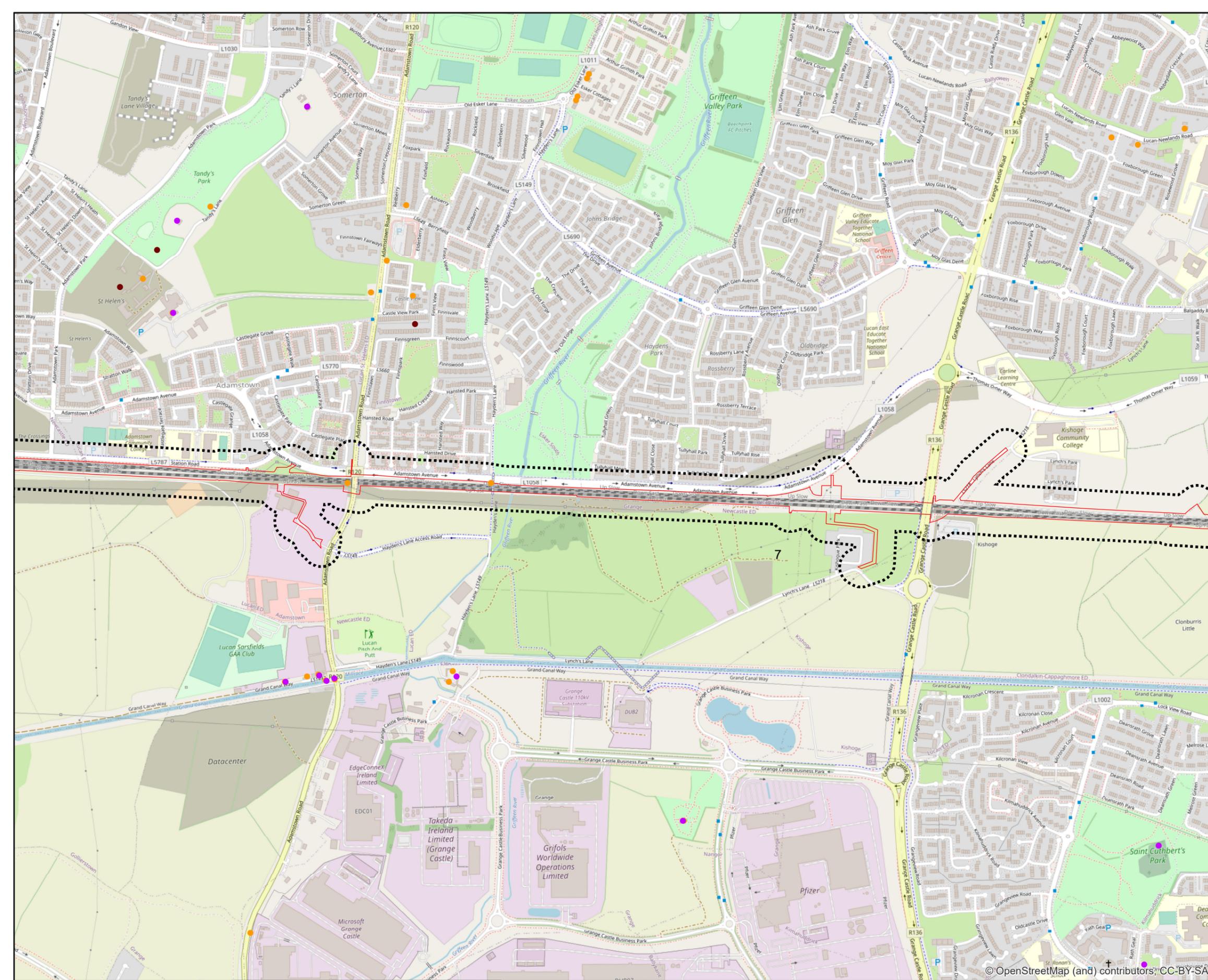


Rev	Date	Dm	Ch'd	App'd	Description
v03	01/02/2023	JS	CD	CR	Structures of Architectural Heritage
v02	11/11/2022	JS	CD	CR	Structures of Architectural Heritage
v01	06/09/2022	JS	CD	CR	Description

Date	01/02/2023	Scale	1:10,000 @ A3
Project Code	5195886	Issuer	TTA
Client	Iarnród Éireann Irish Rail		
Supported by			
Drawn	JS	Checked	HF
Approved	AG		

Project Title	DART + SOUTH WEST		
Drawing Title	Figure 21.1 Structures of Architectural Heritage Significance (Sheet 6 of 10)		
Drawing File Name	DP-04-23-DWG-EV-TTA-23808	Version	v03
Status	S3		

DO NOT SCALE USE FIGURED DIMENSIONS ONLY



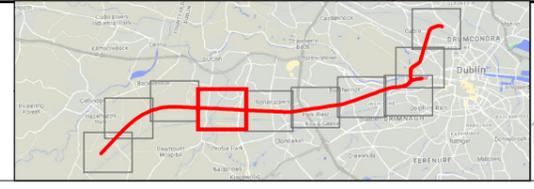
- ### Legend
- Dublin City Industrial Heritage (DCIH)
 - DCC RPS
 - KCC RPS
 - SDCC RPS
 - NIAH
 - Demesnes and Gardens
 - Redline Development Boundary
 - Zone of Influence (50m Buffer)



© OpenStreetMap (and) contributors; CC-BY-SA

© Irish Rail (2022). This drawing is confidential and the copyright in it is owned by Irish Rail. This drawing must not be either loaned, copied or otherwise reproduced in whole or in part or used for any purpose without the prior permission of Irish Rail.

© Ordnance Survey Ireland and government of Ireland. All O.S Data used for plans are printed under: "Copyright Ordnance Survey Ireland" Survey No. 0039722. (OSI Aerial Data or OSI Lidar Data). All elevations are in metres and relate to OSI Geoid Model (OSGM02) Mean Head as defined by existing Project Control. All Co-ordinates are in Irish Transverse Mercator Grid (ITM) as defined by OSI active GPS station Tallaght College (TLG).



		Rev	Date	Dm	Ch'kd	App'd	Description
		v03	01/02/2023	JS	CD	CR	Structures of Architectural Heritage
		v02	11/11/2022	JS	CD	CR	Structures of Architectural Heritage
		v01	06/09/2022	JS	CD	CR	Description

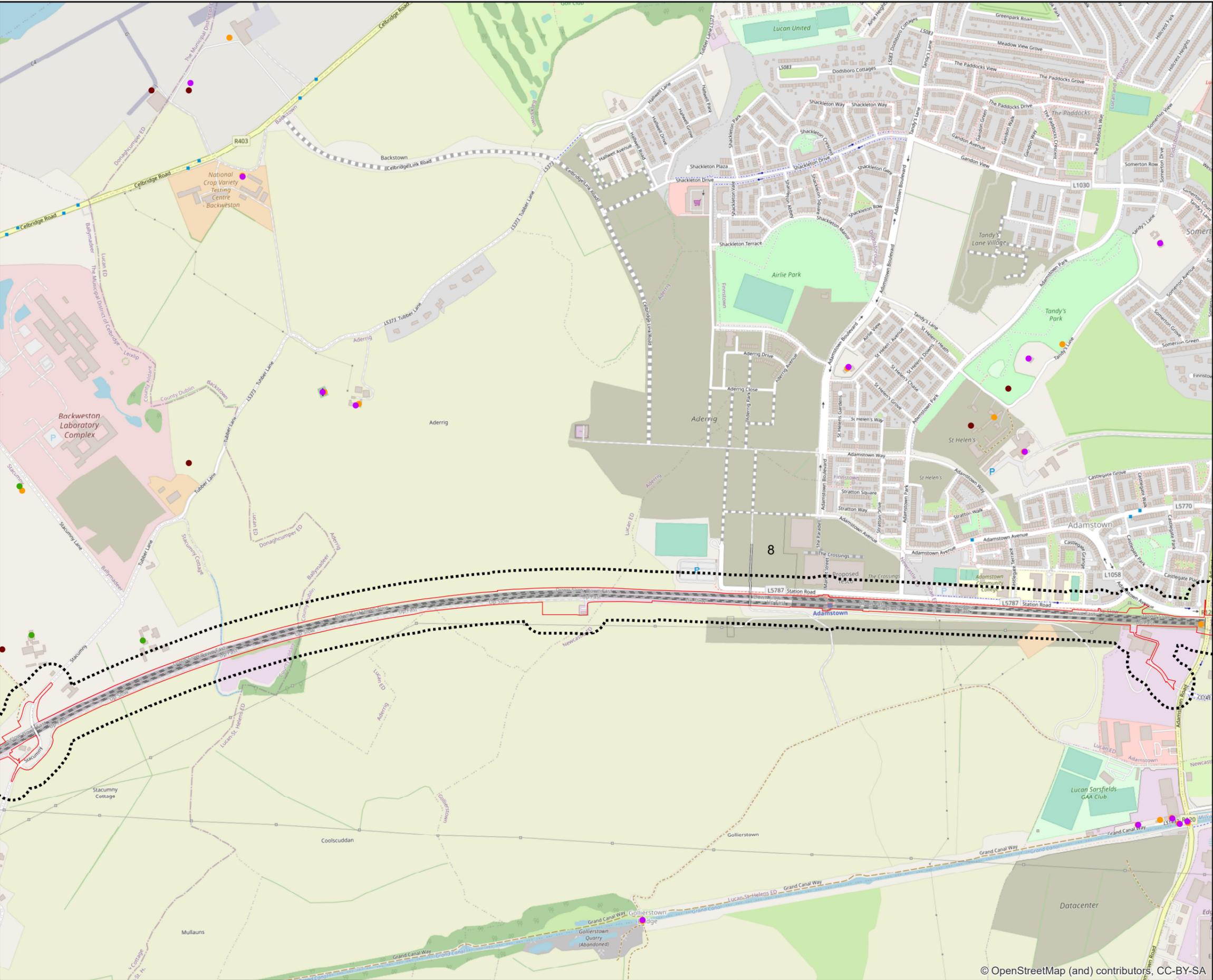
Client		Engineering Designer	
Date		Scale	
01/02/2023		1:10,000 @ A3	
Project Code		OMS Code	
5195886		JS HF AG	
Issuer		Checked	
TTA		HF	
Approved		AG	

Project Title		DART + SOUTH WEST	
Drawing Title		Figure 21.1 Structures of Architectural Heritage Significance (Sheet 7 of 10)	
Drawing File Name		Version	
DP-04-23-DWG-EV-TTA-23808		v03	
Status		S3	

DO NOT SCALE USE FIGURED DIMENSIONS ONLY

Legend

- Dublin City Industrial Heritage (DCIH)
- DCC RPS
- KCC RPS
- SDCC RPS
- NIAH
- Demesnes and Gardens
- Redline Development Boundary
- Zone of Influence (50m Buffer)



© OpenStreetMap (and) contributors, CC-BY-SA



© Irish Rail (2022). This drawing is confidential and the copyright in it is owned by Irish Rail. This drawing must not be either loaned, copied or otherwise reproduced in whole or in part or used for any purpose without the prior permission of Irish Rail.

© Ordnance Survey Ireland and government of Ireland. All O.S Data used for plans are printed under: "Copyright Ordnance Survey Ireland" Survey No. 0039722. (OSI Aerial Data or OSI Lidar Data). All elevations are in metres and relate to OSI Geoid Model (OSGM02) Malin Head as defined by existing Project Control. All Co-ordinates are in Irish Transverse Mercator Grid (ITM) as defined by OSI active GPS station Tallaght College (TLLG).



Rev	Date	Dm	Chk'd	App'd	Description
v03	01/02/2023	JS	CD	CR	Structures of Architectural Heritage
v02	11/11/2022	JS	CD	CR	Structures of Architectural Heritage
v01	06/09/2022	JS	CD	CR	Description

Client: **Iarnród Éireann Irish Rail**

Engineering Designer: **ATKINS** (Member of the SNC Lavalin Group)

Supported by: **RPS**

Date: 01/02/2023 | Scale: 1:10,000 @ A3

Project Code: 5195886 | Issuer: TTA

Drawn: JS | Checked: HF | Approved: AG

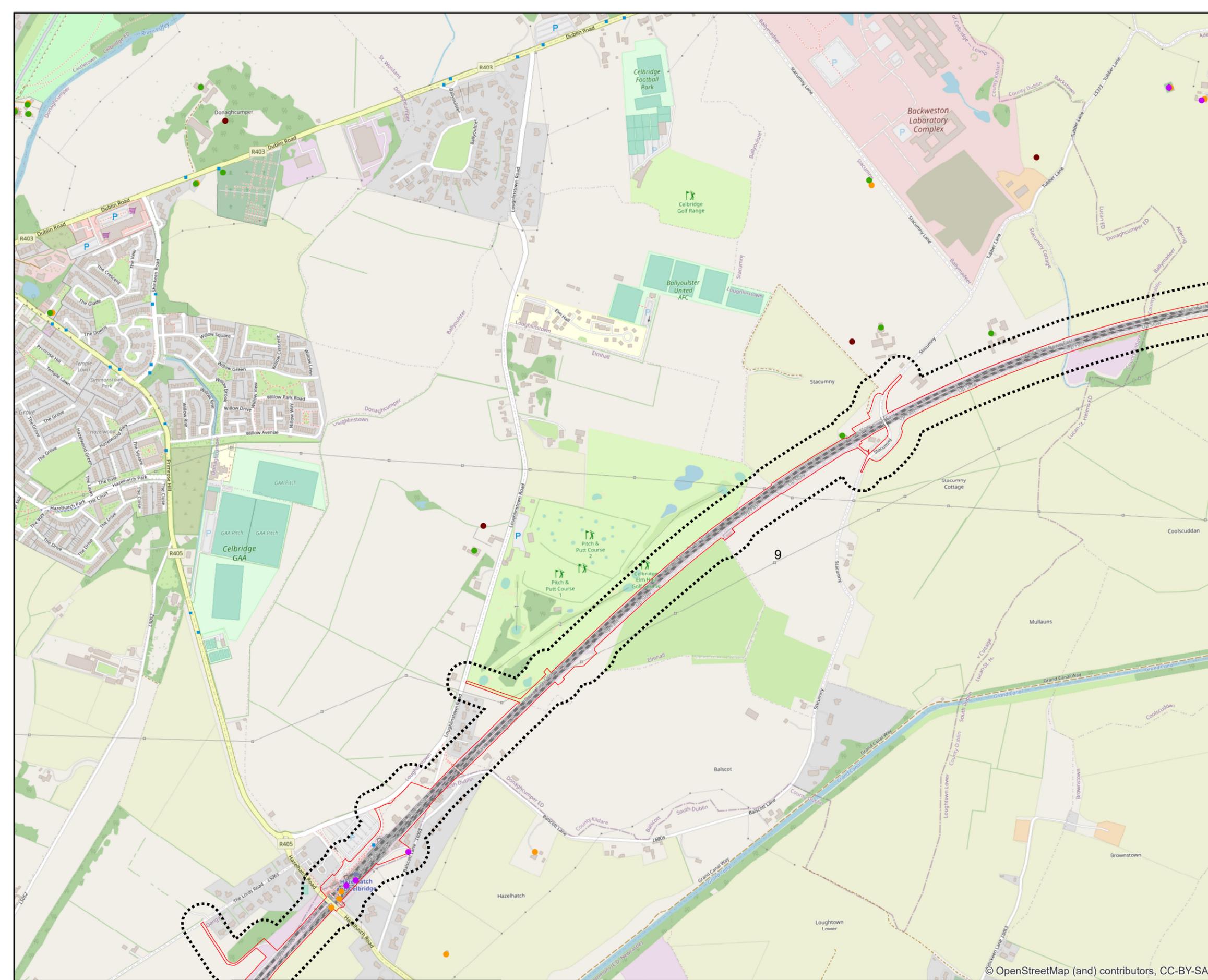
QMS Code: _____

Project Title	DART + SOUTH WEST		
Drawing Title	Figure 21.1 Structures of Architectural Heritage Significance (Sheet 8 of 10)		
Drawing File Name	DP-04-23-DWG-EV-TTA-23808	Version	v03
Status	S3		

DO NOT SCALE USE FIGURED DIMENSIONS ONLY

Legend

- Dublin City Industrial Heritage (DCIH)
- DCC RPS
- KCC RPS
- SDCC RPS
- NIAH
- Demesnes and Gardens
- Redline Development Boundary
- Zone of Influence (50m Buffer)



© OpenStreetMap (and) contributors, CC-BY-SA

© Irish Rail (2022). This drawing is confidential and the copyright in it is owned by Irish Rail. This drawing must not be either loaned, copied or otherwise reproduced in whole or in part or used for any purpose without the prior permission of Irish Rail.

© Ordnance Survey Ireland and government of Ireland. All O.S Data used for plans are printed under: "Copyright Ordnance Survey Ireland" Survey No. 0039722. (OSi Aerial Data or OSi Lidar Data). All elevations are in metres and relate to OSi Geoid Model (OSGM02) Malin Head as defined by existing Project Control. All Co-ordinates are in Irish Transverse Mercator Grid (ITM) as defined by OSi active GPS station Tallaght College (TLLG).



Rev	Date	Dm	Chk'd	App'd	Description	Client	
v03	01/02/2023	JS	CD	CR	Structures of Architectural Heritage		
v02	11/11/2022	JS	CD	CR	Structures of Architectural Heritage		
v01	06/09/2022	JS	CD	CR	Description	Supported by:	

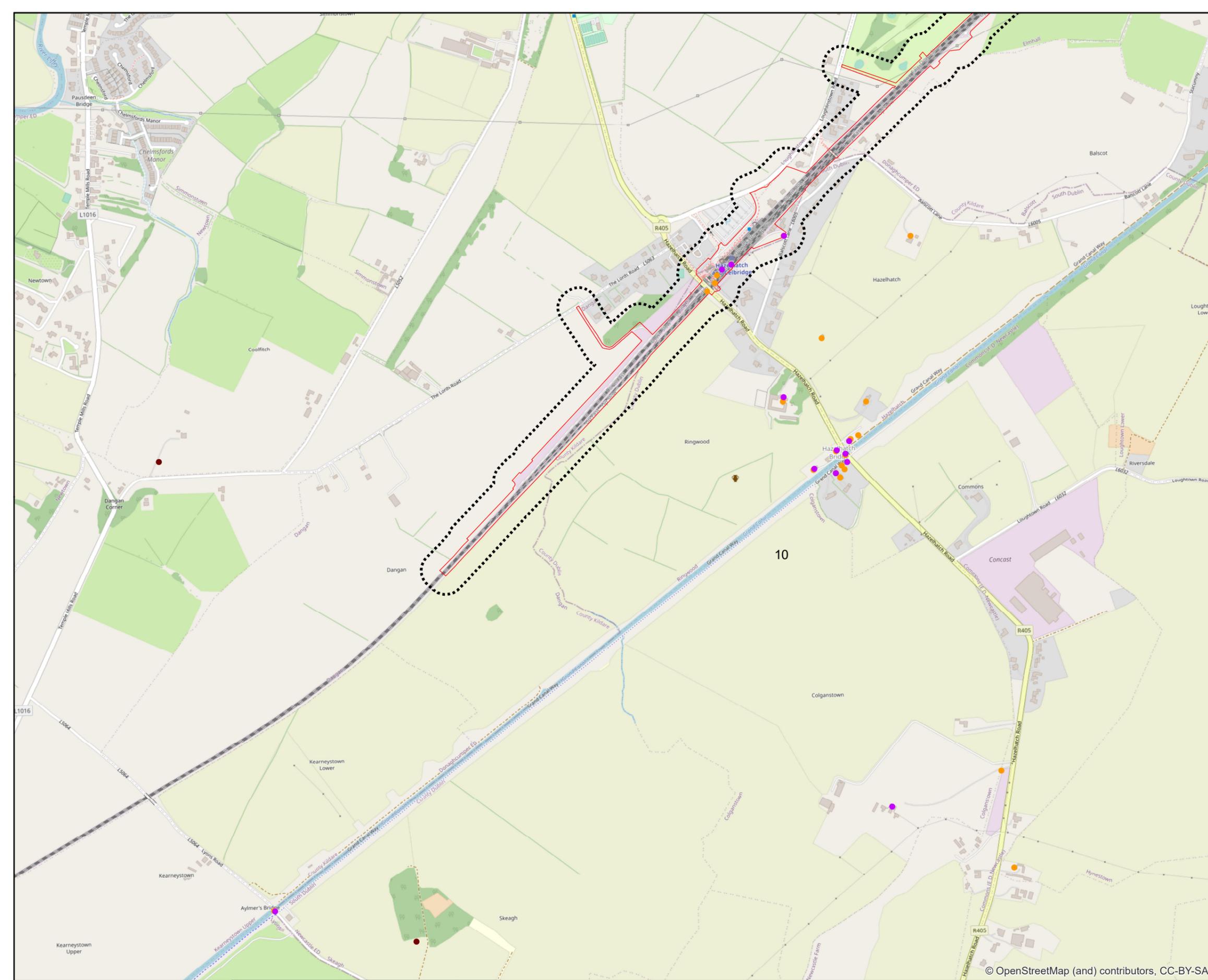
Date	01/02/2023	Scale	1:10,000 @ A3	Drawn	JS	Checked	HF	Approved	AG
Project Code	5195886	Issuer	TTA	QMS Code					

Project Title	DART + SOUTH WEST		
Drawing Title	Figure 21.1 Structures of Architectural Heritage Significance (Sheet 9 of 10)		
Drawing File Name	DP-04-23-DWG-EV-TTA-23808	Version	v03
Status	S3		

DO NOT SCALE USE FIGURED DIMENSIONS ONLY

Legend

- Dublin City Industrial Heritage (DCIH)
- DCC RPS
- KCC RPS
- SDCC RPS
- NIAH
- Demesnes and Gardens
- Redline Development Boundary
- Zone of Influence (50m Buffer)



© OpenStreetMap (and) contributors, CC-BY-SA



© Irish Rail (2022). This drawing is confidential and the copyright in it is owned by Irish Rail. This drawing must not be either loaned, copied or otherwise reproduced in whole or in part or used for any purpose without the prior permission of Irish Rail.

© Ordnance Survey Ireland and government of Ireland. All O.S Data used for plans are printed under: "Copyright Ordnance Survey Ireland" Survey No. 0039722. (OSI Aerial Data or OSI Lidar Data) & Survey No. 2022/OSI_NMA_180 (OSI Vector Data). All elevations are in metres and relate to OSI Geoid Model (OSGM02) Mean Head as defined by existing Project Control. All Co-ordinates are in Irish Transverse Mercator Grid (ITM) as defined by OSI active GPS station Tallaght College (TLLG).



Rev	Date	Drn	Chk'd	App'd	Description
v03	01/02/2023	JS	CD	CR	Structures of Architectural Heritage
v02	11/11/2022	JS	CD	CR	Structures of Architectural Heritage
v01	06/09/2022	JS	CD	CR	Description

Client: **Iarnród Éireann Irish Rail**

Engineering Designer: **ATKINS** (Member of the SNC-Lavalin Group)

Supported by: **RPS**

Date: 01/02/2023 | Scale: 1:10,000 @ A3

Project Code: 5195886 | Issuer: TTA

Drawn: JS | Checked: HF | Approved: AG

QMS Code: _____

Project Title	DART + SOUTH WEST		
Drawing Title	Figure 21.1 Structures of Architectural Heritage Significance (Sheet 10 of 10)		
Drawing File Name	DP-04-23-DWG-EV-TTA-23808	Version	v03
Status	S3		

DO NOT SCALE USE FIGURED DIMENSIONS ONLY