



DART+ Programme DART+ Maynooth Line Preliminary Options Selection Report - Volume 2: Drawings

ENVIRONMENTAL (GENERAL) DRAWINGS

MAY-MDC MAY-MDC

MAY-MDC MAY-MDC

MAY-MDC

MAY-MDC

MAY-MDC

MAY-MDC MAY-MDC

MAY-MDC









C-ENV-ROUT-DR-EN-0001	Preliminary Options Selection - Location Plan
C-ENV-ROUT-DR-EN-0002	Preliminary Options Selection - Road Network & Rivers
C-ENV-ROUT-DR-EN-0003	Preliminary Options Selection - Bedrock Types
C-ENV-ROUT-DR-EN-0004	Preliminary Options Selection - Quaternary Geology
C-ENV-ROUT-DR-EN-0005	Preliminary Options Selection - Groundwater Vulnerability
C-ENV-ROUT-DR-EN-0006	Preliminary Options Selection - Aquifer Bed
C-ENV-ROUT-DR-EN-0007	Preliminary Options Selection - Source Protection Areas
C-ENV-ROUT-DR-EN-0008	Preliminary Options Selection – European Designated Sites
C-ENV-ROUT-DR-EN-0009	Preliminary Options Selection – Natural Heritage Areas and proposed Natural Heritage Ar
C-ENV-ROUT-DR-EN-1100	Preliminary Options Selection – Planning Policy (Development Plan Zoning)





An Roinn Iompair Turasóireachta agus Spóirt Department of Transport,



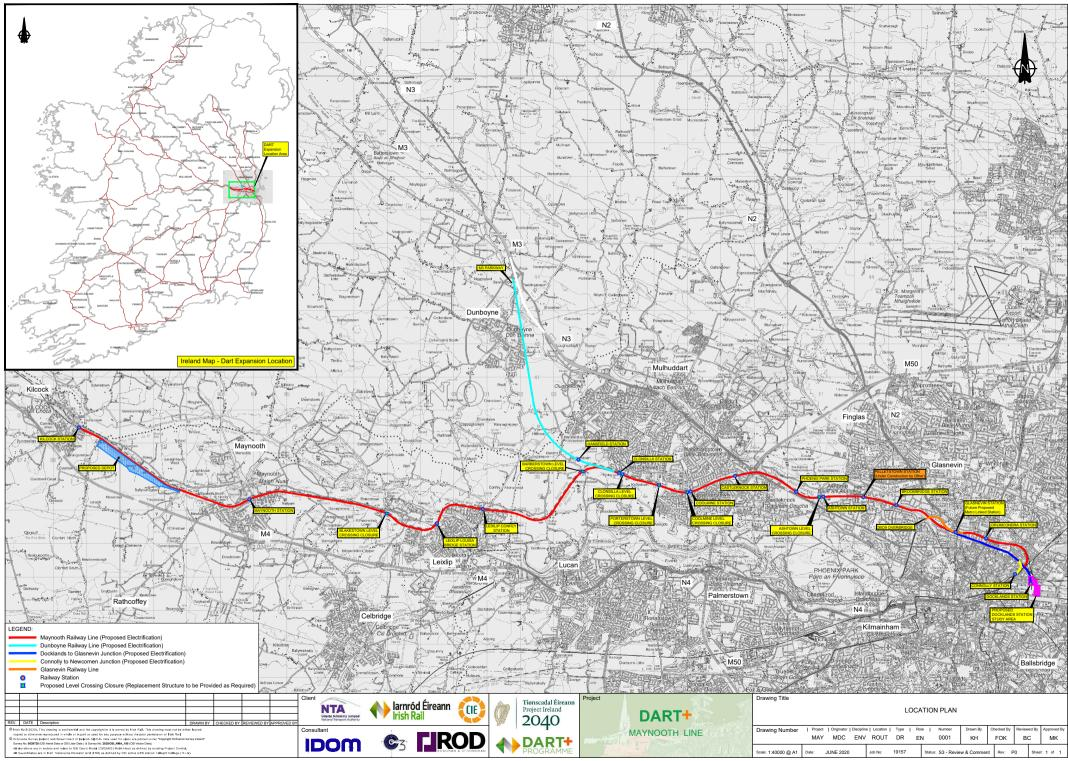




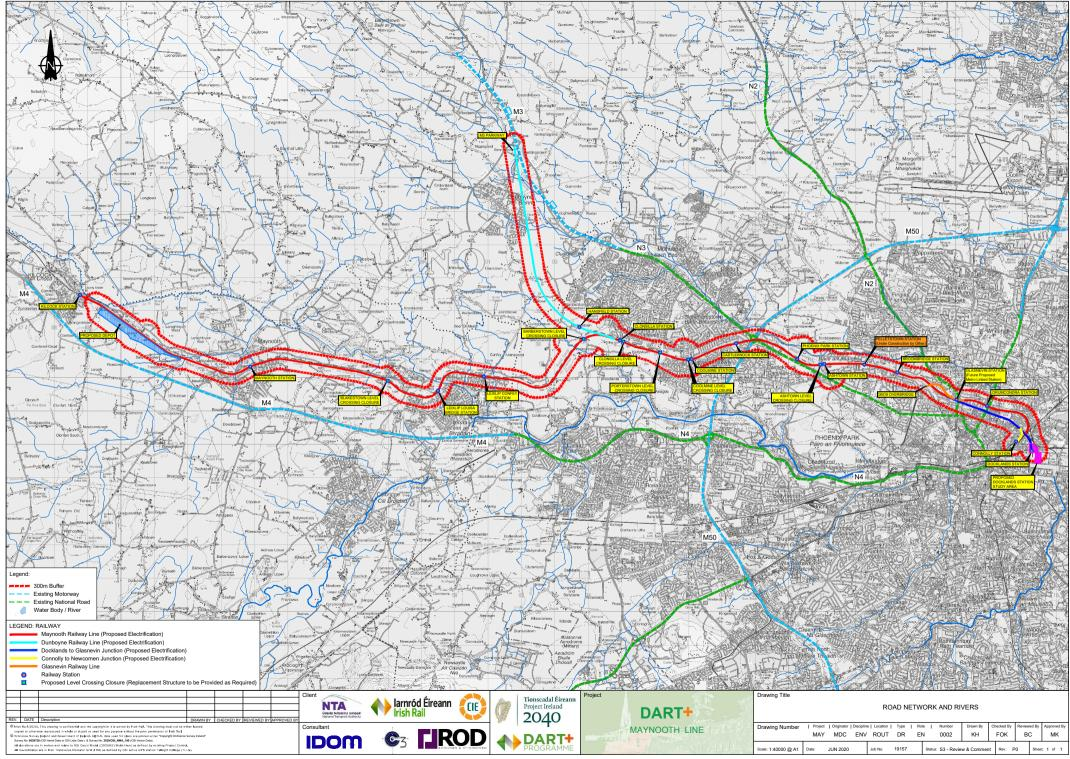
Areas



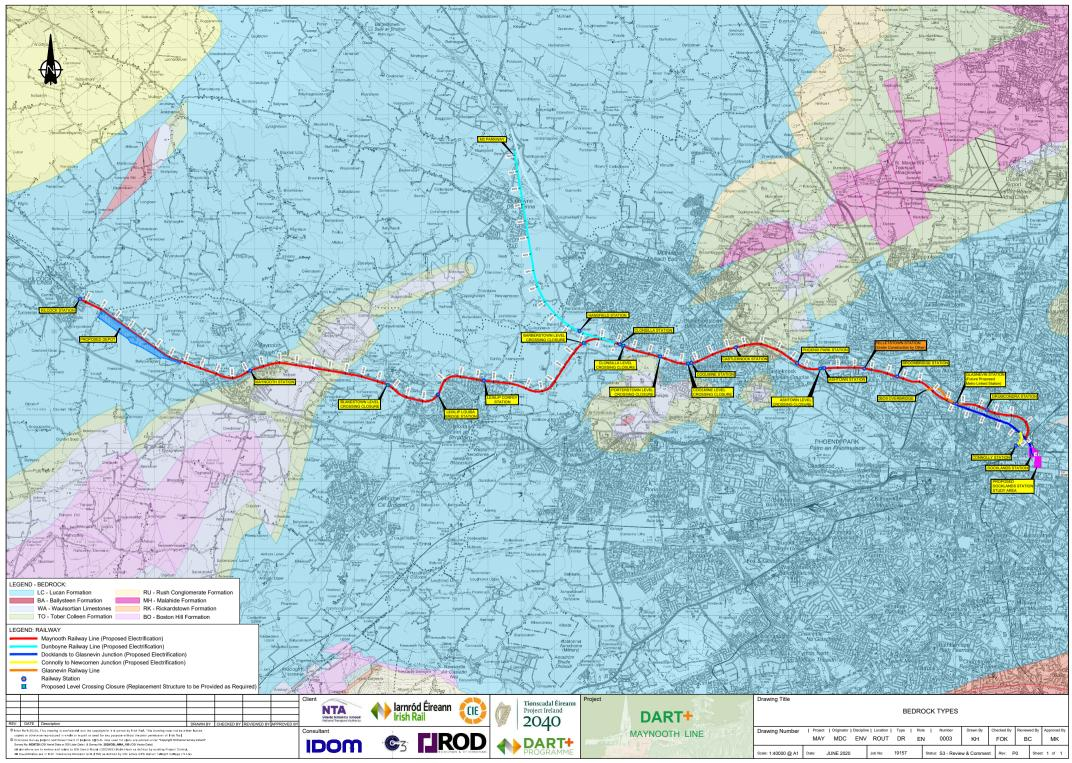


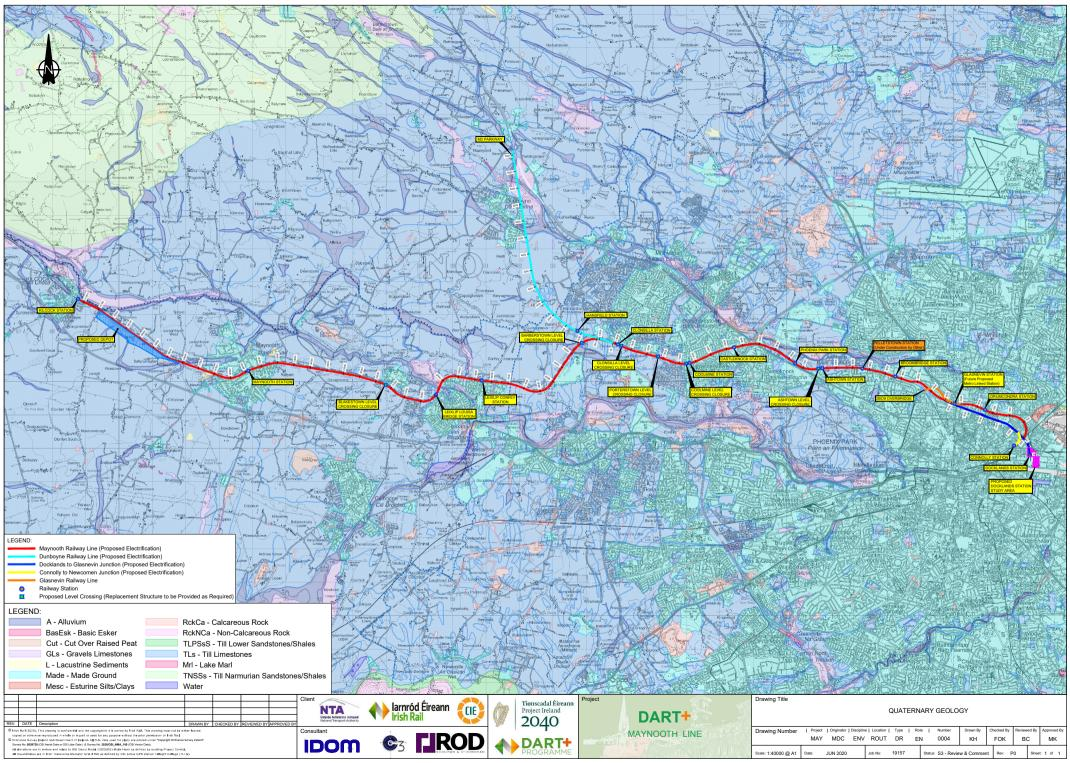


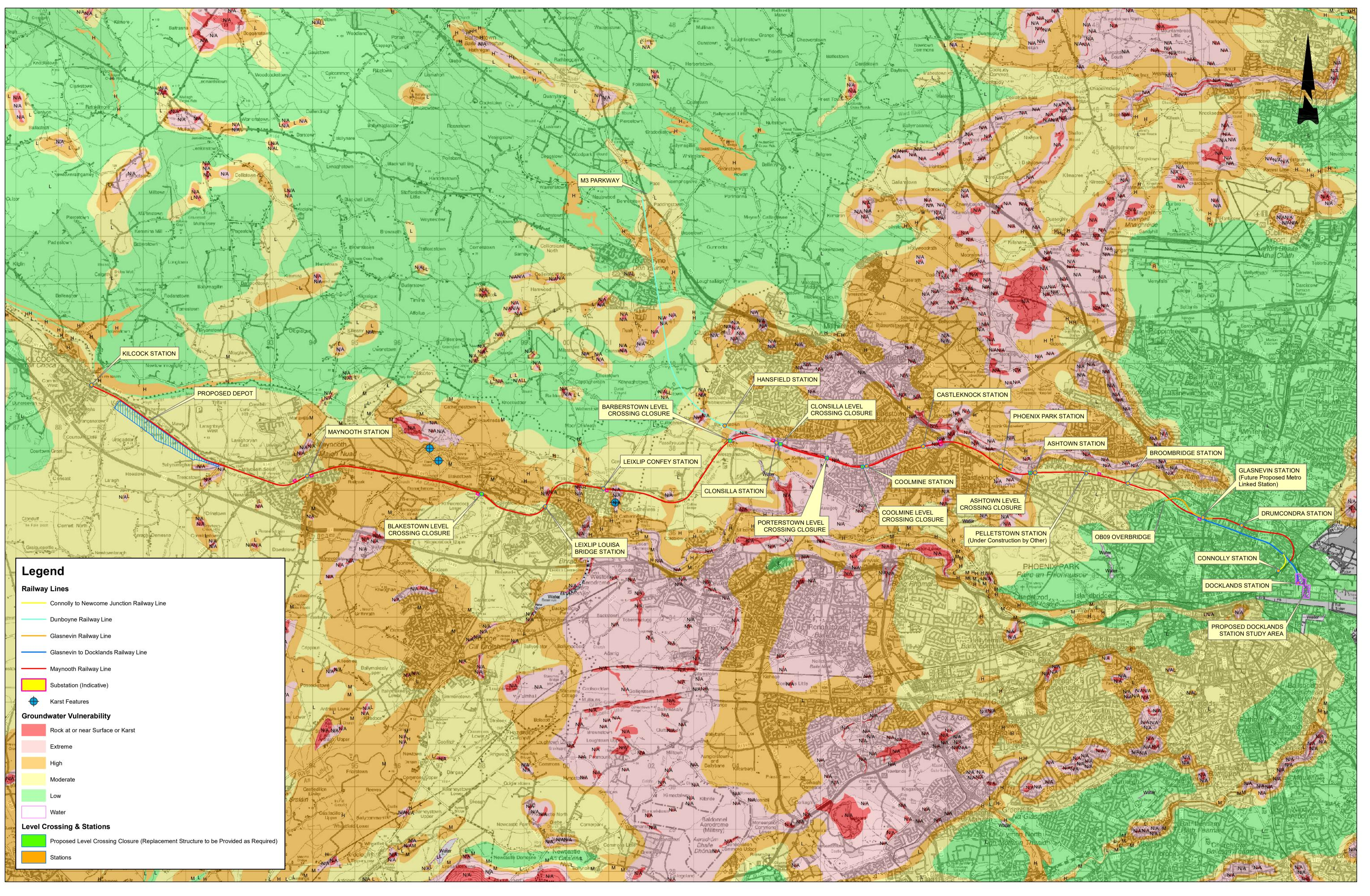
02 July 2020 16:15:26 J:2019/1915719157-02_WIP08 MODELS/01 CAD/01 DWG/01 STG 2 - OPTION SELECTION/OPTION SELECTION/REPORT/DWG/OVERALL SCHEMEIMAY-MDC-ENV-ROUT-D-R-EN-0001_WIP.DWG



20 July 2020 15:23:07 J:2019(19157)19157-02_WIP/08 MODELS/01 CAD/01 DWG/01 STG 2 - OPTION SELECTION/OPTION SELECTION/REPORTID/WG/OVERALL SCHEMEIMAY-MDC-ENV-ROUT-DR-EN-0002_WIP.DWG







							Client NTA Údarás Náisiúnta Iompair National Transport Authority	A larn
REV.	DATE	Description	DRAWN BY	CHECKED BY	REVIEWED BY	APPROVED BY	Haddhar Hansport Additing	
)). This drawing is confidential and the copyright in it is owned by Irish Rail. This drawing must not be erwise reproduced in whole or in part or used for any purpose without the prior permission of Irish Rail.	either loaned,				Consultant	
		ey Ireland and Government of Ireland. All O.S. data used for plans are printed under "Copyright Ordnance 20 DSI Aerial Data or OSI Lidar Data) & Survey No. 2020/OSi_NMA_180 (OSiVector Data)	Survey Ireland "				IDOM	· 💽 🏹
		re in metres and relate to OSi Geoid Model (OSGM02) Malin Head as defined by existing Project Control as are in Irish Transverse Mercator Grid (ITM) as defined by OSi active GPS station Tallaght College (TL						

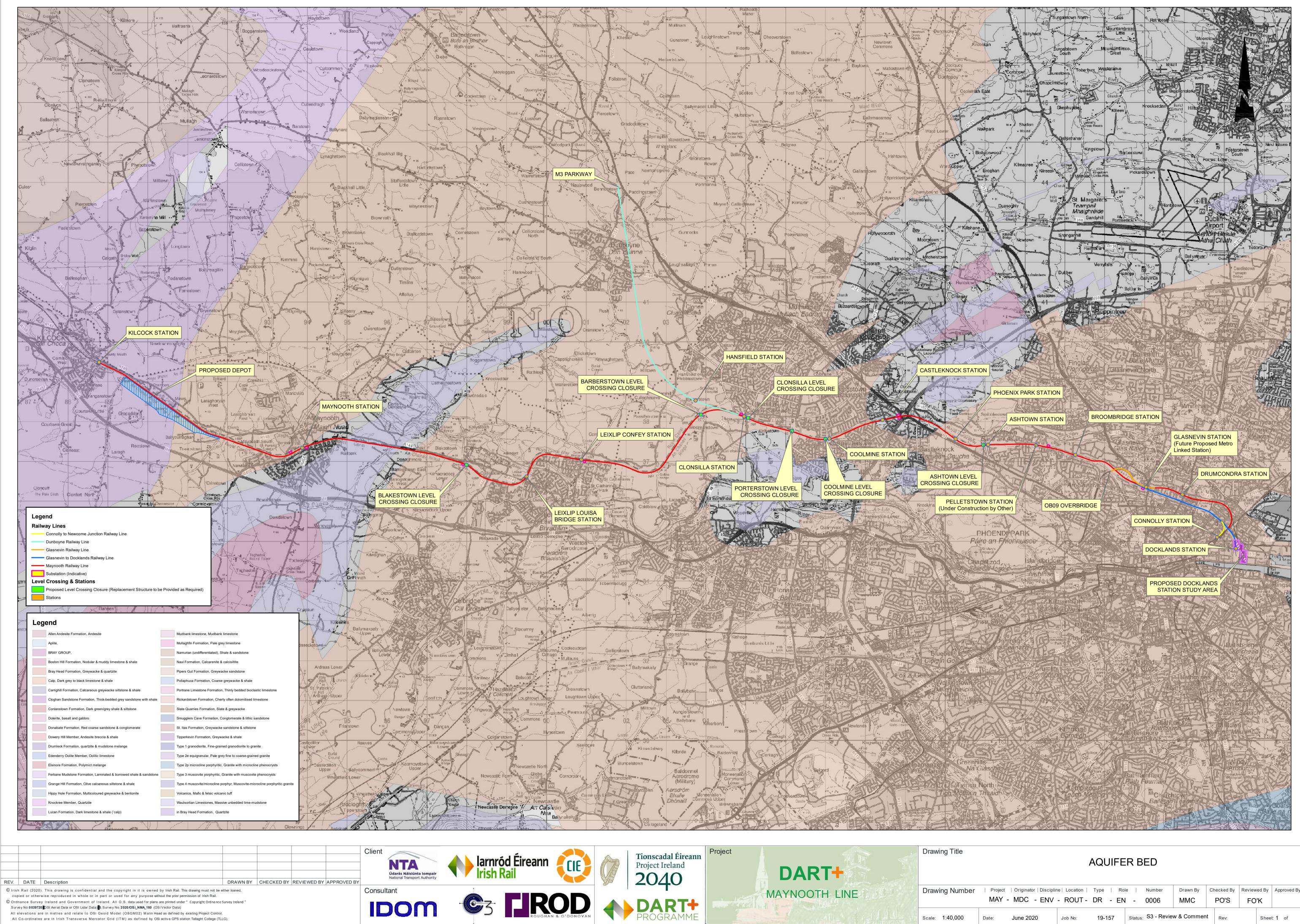




Drawing Number Scale: 1:40,000 Date:

GROUNDWATER VULNERABILITY & KARST FEATURES

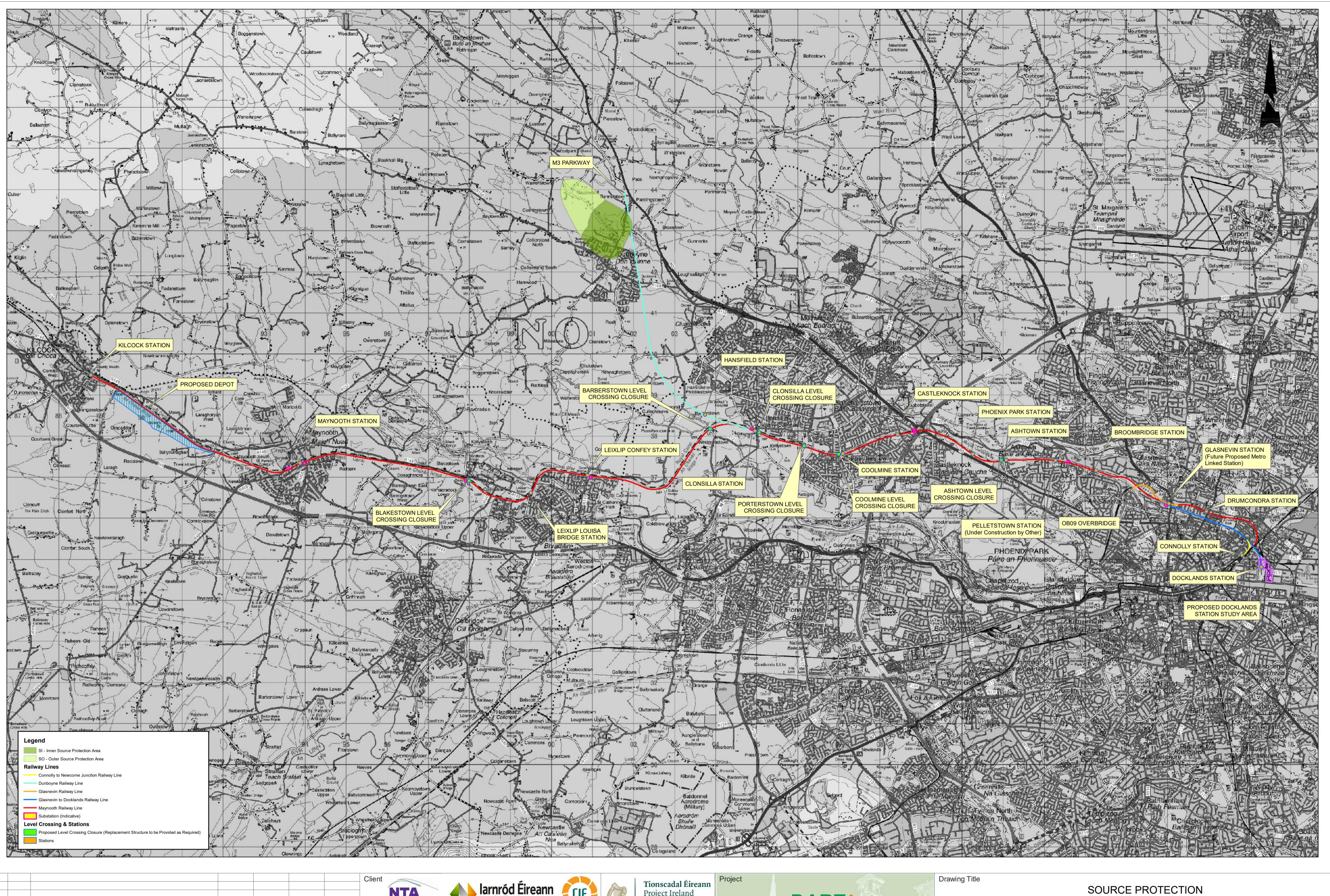
roject	Originator Disciplin	e Location	Type Ro	le	Number	Drawn By	Checked By	Reviewe	ed By	Approved By
MAY ·	- MDC - ENV	- ROUT -	DR - El	N -	0005	MMC	PO'S	FC)'K	
:	June 2020	Job No:	19-157	Status:	S3 - Revi	ew & Commei	nt Rev:		Shee	t: 1 of



	copied or	otherwise	reproduce	ed in	whole	or i	n part	or	used	for	any	purpose	without	the
a	Ordnanaa	Survey Ire	land and	Cava	rnmon	t of	Irolon	a		с	oto u	and for pla	no oro	nrin

Document Path: J:\2019\19157\19157-02_WIP\08 MODELS\05 GIS\01 MXD\MAY-MDC-ENV-ROUT-DR-EN-0006 P0 (Aquifer Bed).mxd 20 August 2020 10:29:55

oject Originator Disciplin AY - MDC - ENV			1	Number 0006	Drawn By MMC	Checked By PO'S	Review FO	-	Approved By
June 2020	Job No:	19-157	Status	: S3 - Review	w & Commen	t _{Rev:}		Sheet	: 1 of



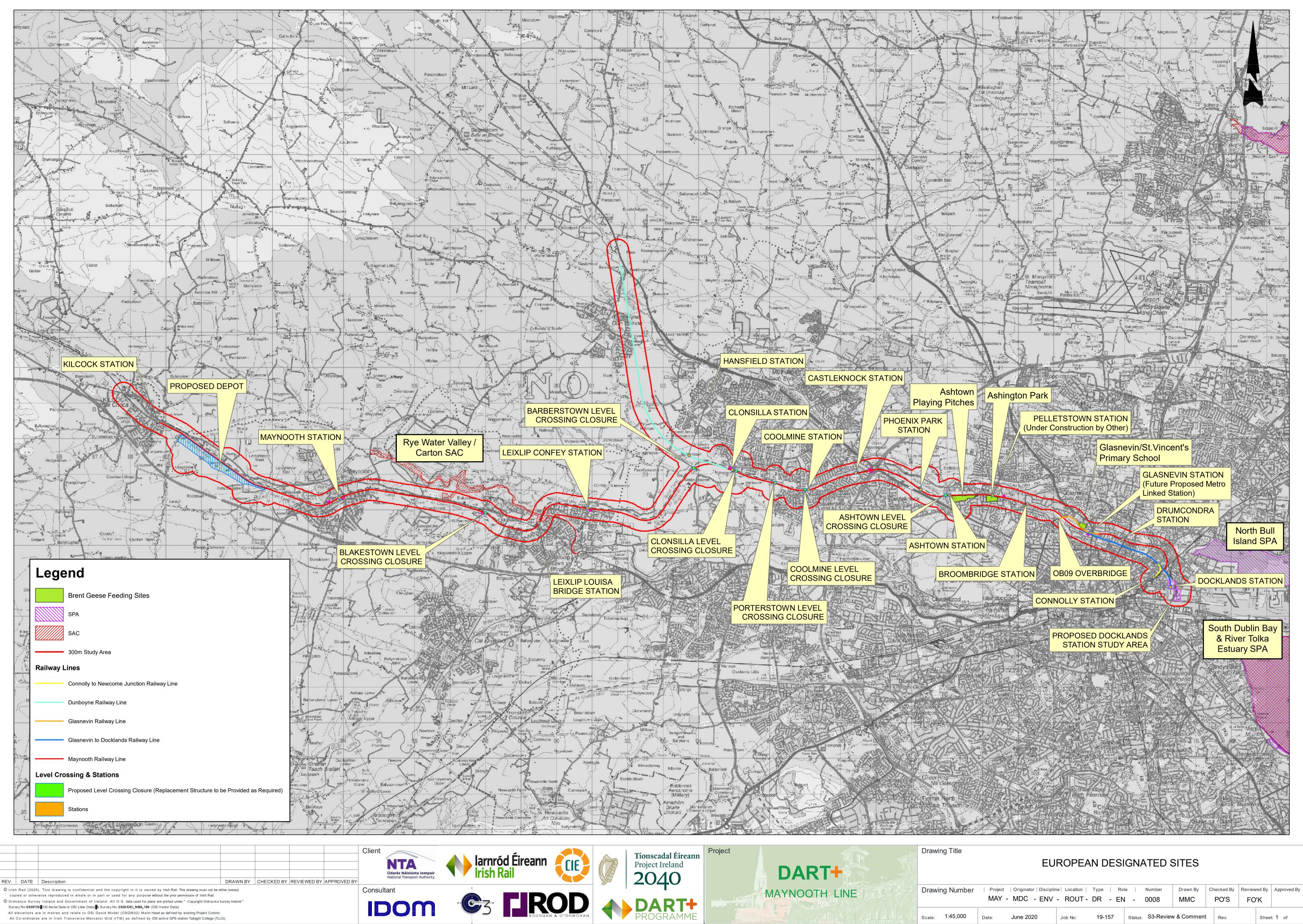
							Údarás Náisiúnta Iompair National Transport Authority	Iar
REV.	DATE	Description	DRAWN BY	CHECKED BY	REVIEWED BY	APPROVED BY	<u> </u>	
© Irist	Rail (2020)). This drawing is confidential and the copyright in it is owned by Irish Rail. This drawing must not be e	ither loaned,				Consultant	1
cop	ied or otherv	wise reproduced in whole or in part or used for any purpose without the prior permission of Irish Rail.					1	
© Ordr	ance Surve	y Ireland and Government of Ireland. All O.S. data used for plans are printed under " Copyright Ordnance S	Survey Ireland "					
Surv	ey No. 0039720	0 OSI Aerial Data or OSI Lidar Data) & Survey No. 2020/OSi_NMA_180 (OSi Vector Data)						
All e	levations ar	e in metres and relate to OSi Geoid Model (OSGM02) Malin Head as defined by existing Project Control.						<u> </u>
All	Co-ordinates	s are in Irish Transverse Mercator Grid (ITM) as defined by OSi active GPS station Tallaght College (TLL	_G).					
	unt 2020	11,14,21 Desument Bethy U/2010/101E7/101E7 02 ////D		NOF CIENOL MAN			D EN 0007 D0 (Source Drotection)	- maxed



DART+ MAYNOOTH LINE

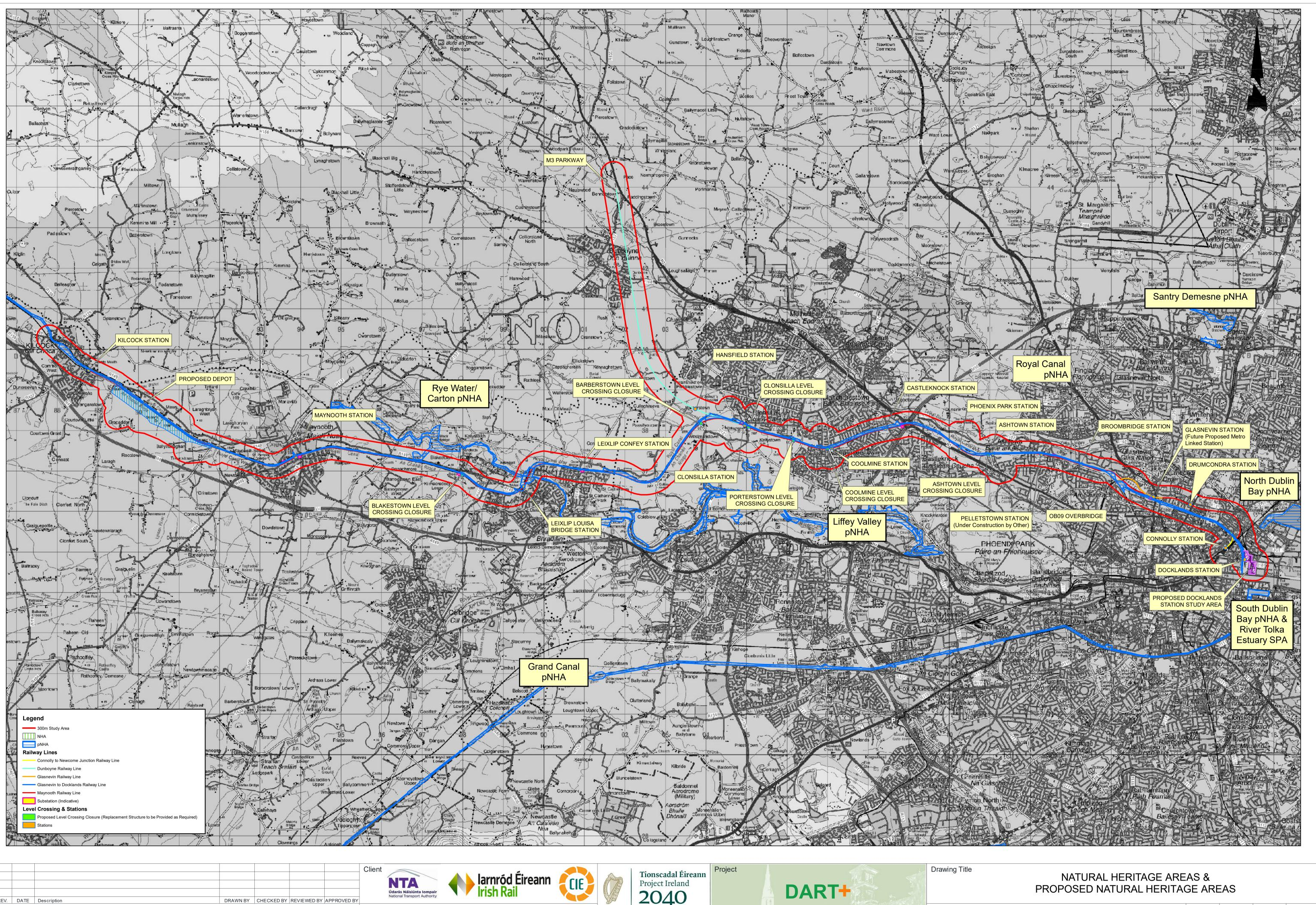
Drawing Number MA Scale: 1:40,000 Date:

June 2020	Job No:	19-157	0007 · S3 - Revie	MMC	t Rev:	FO'K	neet: 1 of
oject Originator Disciplin			 Number	Drawn By	Checked By		By Approved By



²⁰ August 2020 11:43:50 Document Path: J:\2019\19157\19157-02_WIP\08 MODELS\05 GIS\01 MXD\MAY-MDC-ENV-ROUT-DR-EN-0008 P0 (European Designated Sites).mxd

Status: S3-Review & Comment 19-157 June 2020 Job No:



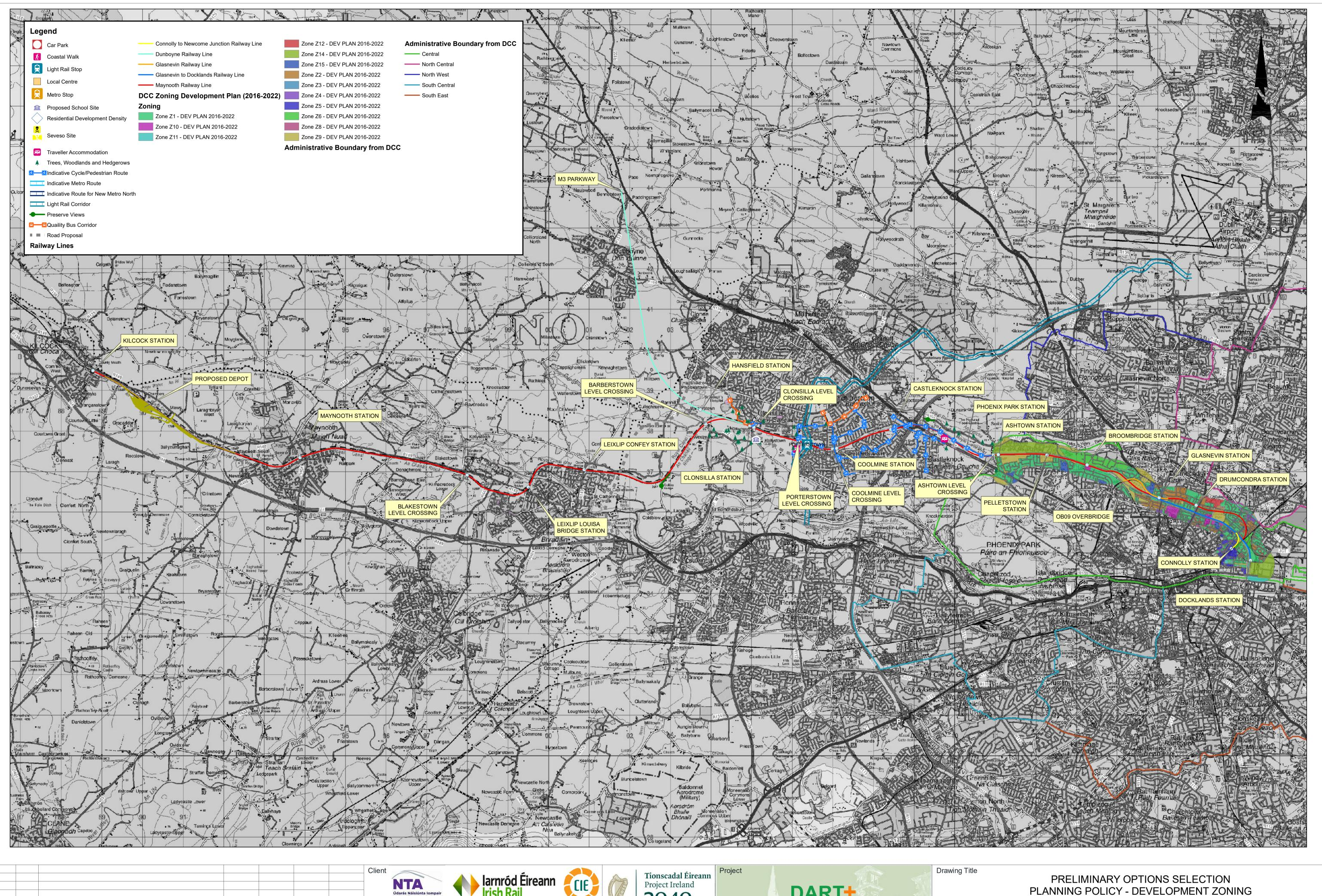
						Client NTA Údarás Náisiúnta Iompair National Transport Authority	I arr
REV.	DATE	Description DRAWN BY	Y CHECKED BY	REVIEWED BY	APPROVED BY	<u> </u>	
	. ,). This drawing is confidential and the copyright in it is owned by Irish Rail. This drawing must not be either loaned,				Consultant	*
cop	ied or other	wise reproduced in whole or in part or used for any purpose without the prior permission of Irish Rail.					
		y Ireland and Government of Ireland. All O.S. data used for plans are printed under "Copyright Ordnance Survey Ireland "					
Surv	ey No. 003972 0	0 OSI Aerial Data or OSI Lidar Data) & Survey No. 2020/OSi_NMA_180 (OSi Vector Data)					5
All e	levations ar	re in metres and relate to OSi Geoid Model (OSGM02) Malin Head as defined by existing Project Control.					
All	Co-ordinates	s are in Irish Transverse Mercator Grid (ITM) as defined by OSi active GPS station Tallaght College (TLLG).					
20 Aug	ust 2020	11:50:22 Document Path: 1:\2019\19157\19157_02_WIP\08_MODEL	S\05 GIS\01 M			R-EN-0009 P0 (NHA's & Propose	d NHA's) myd






M Date:

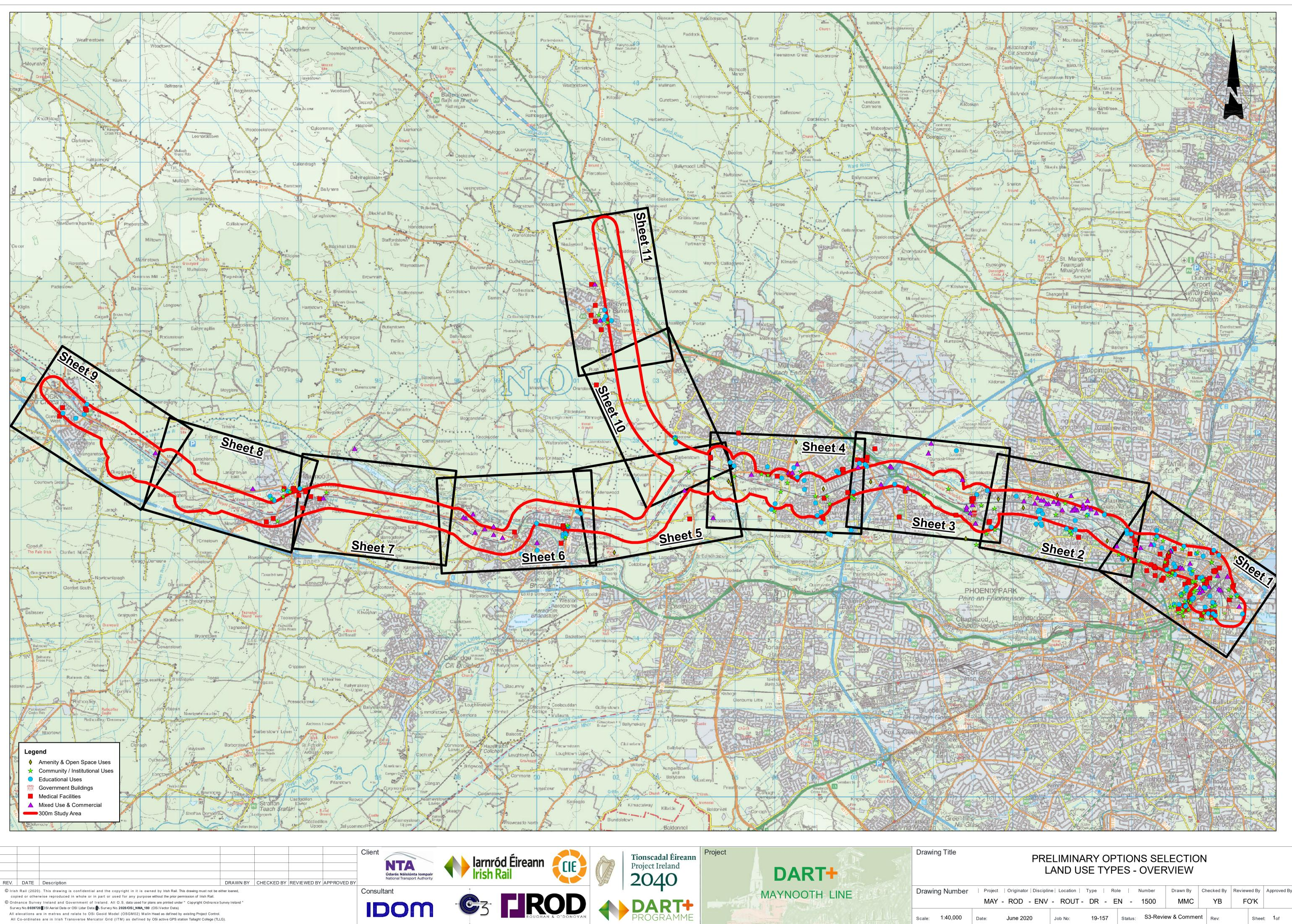
roject	Originator Disciplin	e Location	Type Rol	e	Number	Drawn By	Checked By	Review	ed By	Approved By	
/IAY -	MDC - ENV	- ROUT -	DR - EN	-	0009	MMC	PO'S	FO	'K		
:	June 2020	Job No:	19-157	Status:	S3 - Revie	w & Commen	It Rev:		Shee	t: 1 of	



REV.	DATE	Description	DRAWN BY	CHECKED BY	REVIEWED BY	APPROVED BY	Údarás Náisiúnta Iompair National Transport Authority		la Iri	rr s
© Iris	h Rail (2020). This drawing is confidential and the copyright in it is owned by Irish Rail. This drawing must not be e			<u> ··</u>		Consultant		1	
		wise reproduced in whole or in part or used for any purpose without the prior permission of Irish Rail.								
		ey Ireland and Government of Ireland. All O.S. data used for plans are printed under "Copyright Ordnance S O SI Aerial Data or OSI Lidar Data) & Survey No. 2020/OSi_NMA_180 (OSi Vector Data)	Survey Ireland "					• • • • • • • • • • • • • • • • • • • •		Z
		re in metres and relate to OSi Geoid Model (OSGM02) Malin Head as defined by existing Project Control.								\supset
		s are in Irish Transverse Mercator Grid (ITM) as defined by OSi active GPS station Tallaght College (TI I							-	



roject Originator Disciplin AY - MDC - ENV			1	Number 1100	Drawn By	Checked By	Reviewed By	Approved By
June 2020	Job No:	19-157	Status:	S2 - In	formation	Rev:	Sh	eet: 1 of



								Údarás Náisiúnta Iompair National Transport Authority	h larr
REV.	DATE	Description		DRAWN BY	CHECKED BY	REVIEWED BY	APPROVED BY		
			d the copyright in it is owned by Irish Rail. This art or used for any purpose without the prior perm	•				Consultant	
Su All	veyNo. 003972 elevations a	20 OSI Aerial Data or OSI Lidar Data) & S re in metres and relate to OSi Geo	and. All O.S. data used for plans are printed under ' Survey No. 2020/OSi_NMA_180 (OSiVector Data) oid Model (OSGM02) Malin Head as defined by e or Grid (ITM) as defined by OSi active GPS stati	existing Project Control.				IDOM	
20 Au	aust 2020	15:11:08	Document Path: J:\2019\19157\	19157-02 WIP\08 MODELS	S\05 GIS\01 M	XD\MAY-ROD	-FNV-ROUT-D	R-EN-1500 P0 (Land Use Types),	mxd

Scale: 1:40,000 Date:

roject Originator Discipline Location Type Role Number					Drawn By	Checked By	Reviewed By		Approved By
IAY - ROD - ENV	- ROUT -	DR - EN - 1500		MMC	YB	FO'K			
June 2020	June 2020 Job No: 19-157 Sta		Status:	Status: S3-Review & Commer		t _{Rev:}		Sheet: 1of	