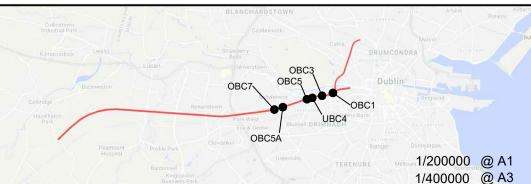


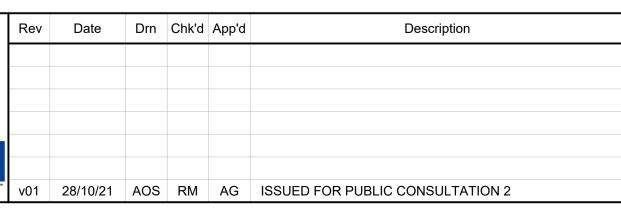
BRIDGE DECK LONGITUDINAL SECTION

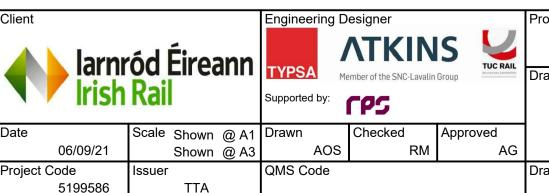
Scale A1 1:100 Scale at A3 1:200

© Irish Rail (2021). This drawing is confidential and the copyright in it is owned by Irish Rail. This drawing must not be either loaned, copied or otherwise reproduced in whole or in part or used for any purpose without the prior permission of Irish Rail.
 © Ordnance Survey Ireland and government of Ireland. All O.S. Data used for plans are printed under: "Copyright Ordnance Survey Ireland" Survey No. 0039721. (OSI Aerial Data or OSI Lidar Data) & Survey No. 2020/OSi_NMA_180 (OSi Vector Data). All elevations are in metres and relate to OSi Geoid Model (OSGM02) Malin Head as defined by existing Project Control. All Co-ordinates are in Irish Transverse Mercator Grid (ITM) as defined by OSi active GPS station Tallaght College (TLLG).









Drawing Title

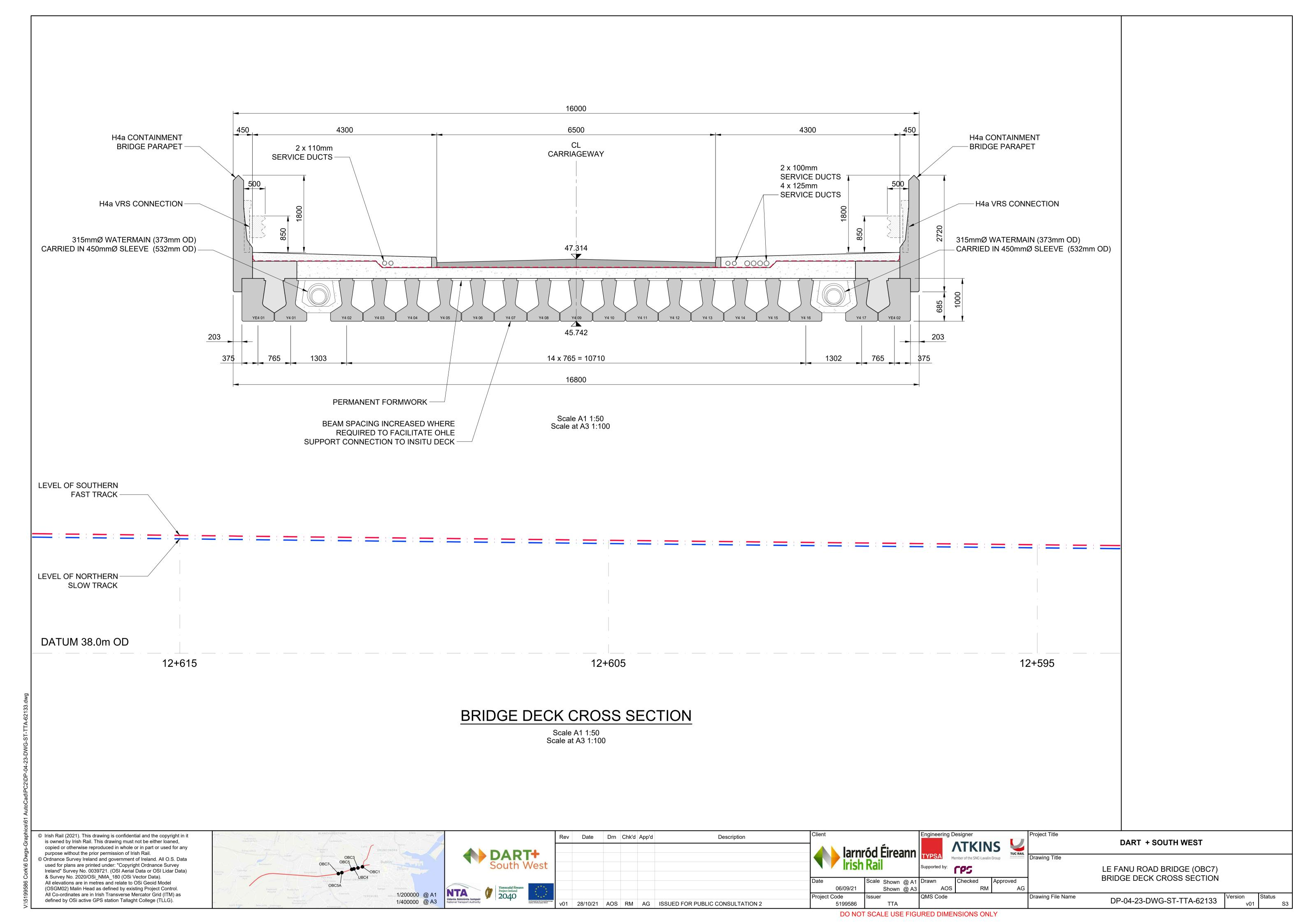
LE FANU ROAD BRIDGE (OBC7)
BRIDGE DECK LONGITUDINAL SECTION

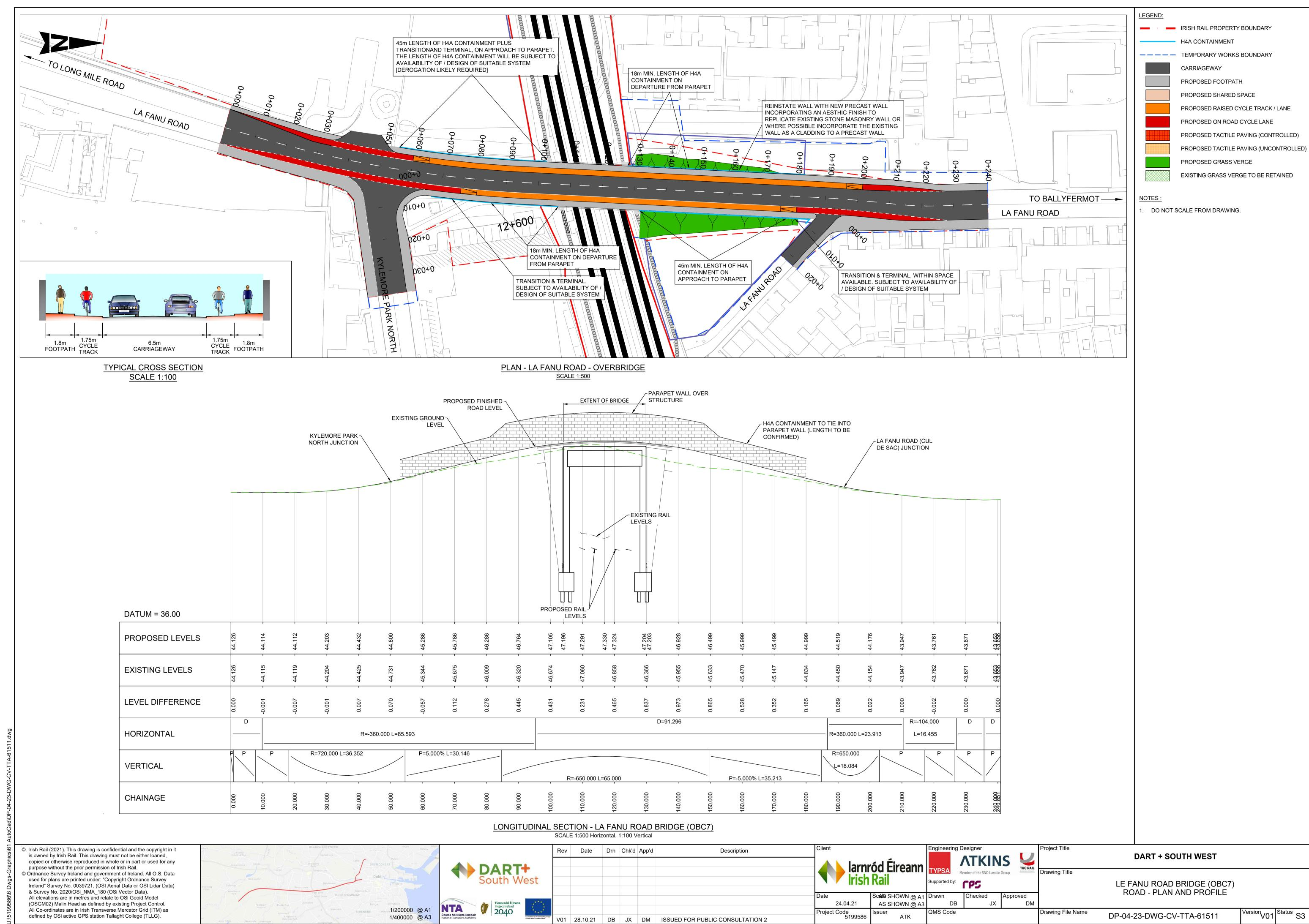
Drawing File Name

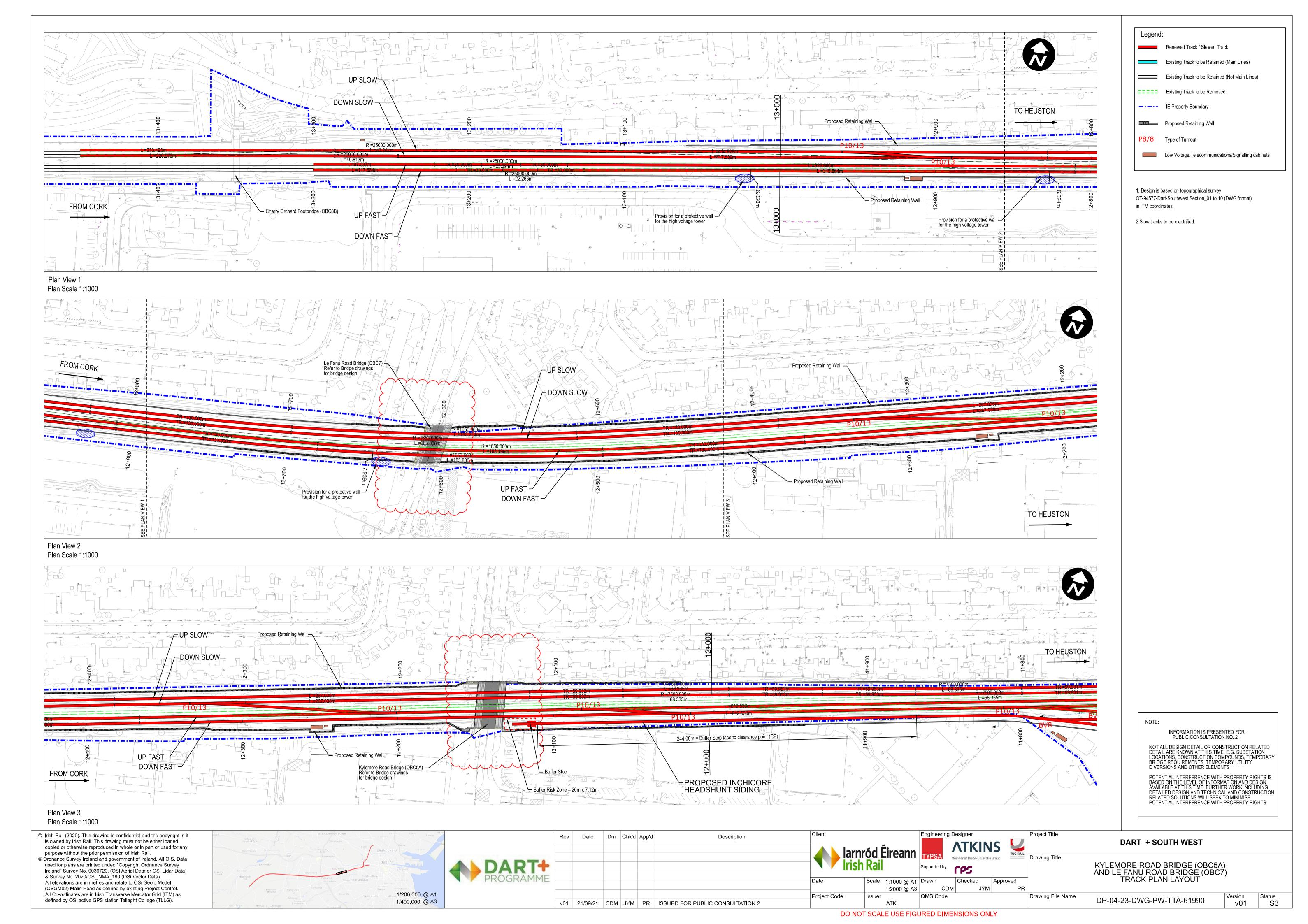
Drawing File Name

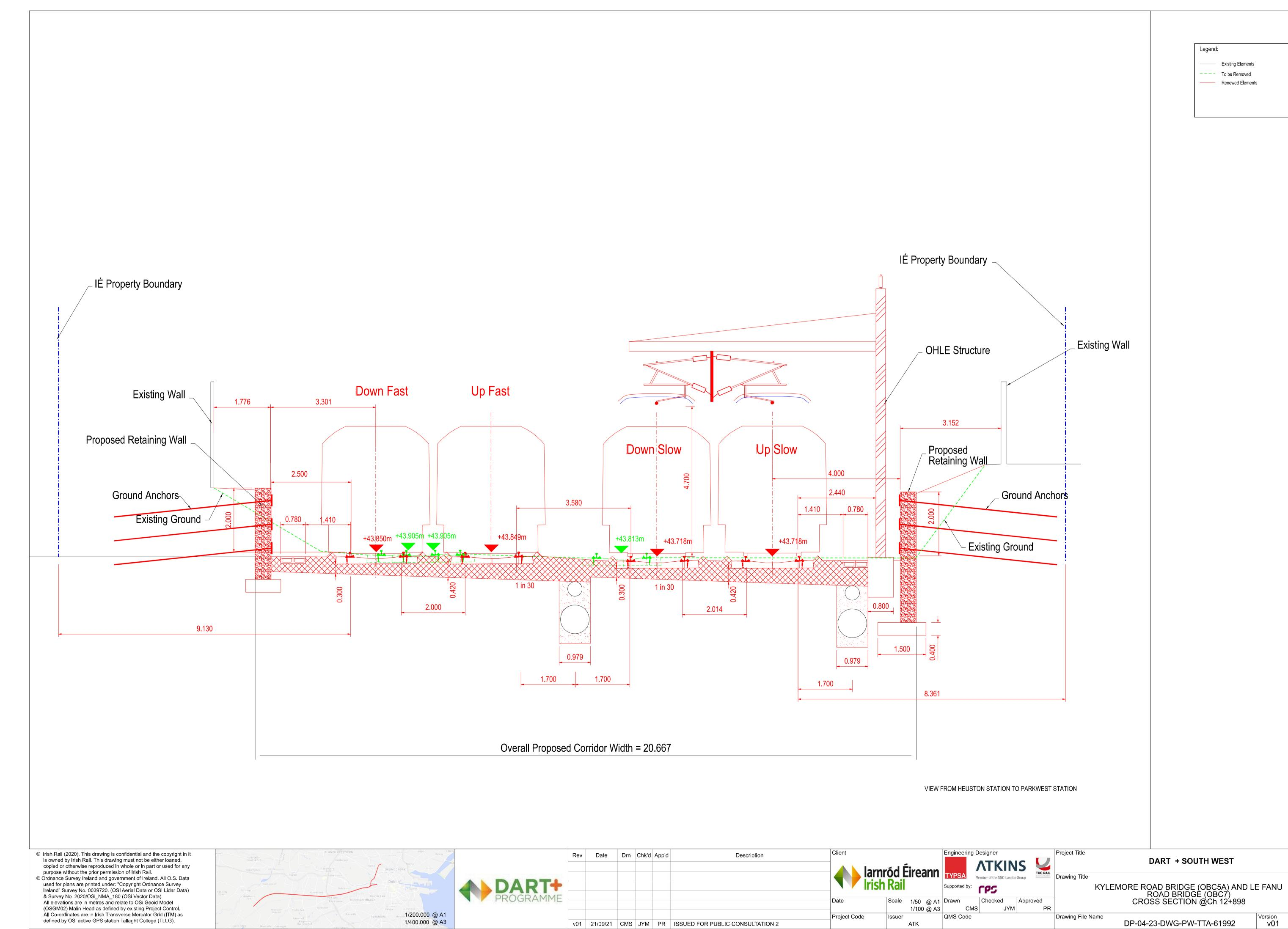
DP-04-23-DWG-ST-TTA-62132

Version
Volume
Volume
Version
Volume
Version
Volume
Version
Volume
Version
Volume
Volume
Version
Volume
Version
Volume
Volume
Version
Volume
Version
Volume
Version
Volume
Volume
Version
Volume
Volume
Version
Volume
Volume
Volume
Version
Volume
Version
Volume
Volume
Volume
Version
Volume
Volume
Volume
Volume
Version
Volume
Volume
Volume
Volume
Version
Volume
Volume
Version
Volume
Volume
Volume
Version
Volume
Volume
Version
Volume
Version
Volume
Volume
Volume
Volume
Version
Volume
Volume
Volume
Version
Volume
Version
Volume
Volum









Status S3

v01